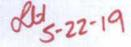
U.S. DEPARTMENT OF HOMELAND SECURITY Federal Emergency Management Agency National Flood Insurance Program

OMB No. 1660-0008 Expiration Date: November 30, 2018

ELEVATION CERTIFICATE Important: Follow the instructions on pages 1–9.



Copy all pages of this Elevation Certificate and all attachments for (1) community official, (2) insurance agent/company, and (3) building owner.

		HON A - PROPERT	Y INFORMATION		FOR INSURANCE COMPANY I
A1. Building Own RICHARDSON BU					Policy Number:
A2. Building Stree Box No. 485 HARBOUR VI		cluding Apt., Unit, Su	ite, and/or Bldg. No.)	or P.O. Route and	Company NAIC Number:
City MYRTLE BEA	ACH _		State South (Carolina —	ZIP Code 29579
		nd Block Numbers, T RWAY LOT 60 TAX N	ax Parcel Number, L AP#180-35-01-046	egal Description, et	c.)
A4. Building Use	(e.g., Resider	ntial, Non-Residential	, Addition, Accessory	etc.) RESIDEN	TIAL
45: Latitude/Long	itude: Lat. N	33-42-02	Long. W 78-56-29	Horizonta	Datum: NAD 1927 X NAD 1983
6. Attach at leas	t 2 photograp	hs of the building if the	ne Certificate is being	used to obtain floor	d insurance.
7. Building Diagr	ram Number	6			
8. For a building	with a crawls	space or enclosure(s)			
a) Square for	otage of craw	space or enclosure(s)	80.00 sq ft	
b) Number of	permanent flo	ood openings in the c	rawlspace or enclosu	re(s) within 1.0 foot	above adjacent grade N/A
c) Total net a	rea of flood o	penings in A8.b	N/A sq	in	
d) Engineere	d flood openia	ngs? Yes 🗵	No -		
	1000 (000 (000 (000 0 00 (000 (000 (000				
O Casa building					
a) Square foo			1515.00 sq	ft	
a) Square foo	tage of attack	ned garage	1515.00 sq ttached garage within		acent grade N/A
b) Number of	tage of attack	ned garage		1.0 foot above adja	acent grade N/A
a) Square foo b) Number of c) Total net an	permanent florea of flood of	ned garage cod openings in the a penings in A9.b	ttached garage within	1.0 foot above adja	acent grade N/A
a) Square foo b) Number of	permanent florea of flood of	ned garage cod openings in the a penings in A9.b	ttached garage within	1.0 foot above adja	acent grade N/A
a) Square foo b) Number of c) Total net an	permanent florea of flood opening	ned garage cod openings in the a cenings in A9.b gs?	ttached garage within	i 1.0 foot above adja q in	FWFH
a) Square foo b) Number of c) Total net an d) Engineered 31. NFIP Community	permanent florea of flood openin	ned garage cod openings in the a cenings in A9.b gs?	ttached garage within N/A s	q in E MAP (FIRM) INF	FWFH
a) Square foo b) Number of c) Total net as d) Engineered	permanent florea of flood openin	ned garage cod openings in the a cenings in A9.b gs?	N/A s No INSURANCE RATE B2. County	q in E MAP (FIRM) INF	ORMATION B3. State South Carolina B9. Base Flood Elevation(s)
a) Square foo b) Number of c) Total net an d) Engineered 31. NFIP Commun HORRY COUNTY	permanent florea of flood opening SI Name & 0 450104	ned garage cod openings in the a cenings in A9.b gs? Yes X ECTION B – FLOOD Community Number B6. FIRM Index	INSURANCE RATE B2. County HORRY B7. FIRM Panel	q in E MAP (FIRM) INF Name B8. Flood	ORMATION B3. State South Carolina
a) Square foo b) Number of c) Total net at d) Engineered 31. NFIP Commun HORRY COUNTY 4. Map/Panel Number 6051 C 0679	permanent florea of flood openin SI nity Name & 0 450104 B5. Suffix	pod openings in the appenings in A9.b gs? Yes ECTION B – FLOOD Community Number B6. FIRM Index Date 09-17-2003	INSURANCE RATE B2. County HORRY B7. FIRM Panel Effective/ Revised Date	q in E MAP (FIRM) INF Name B8. Flood Zone(s) AE	ORMATION B3. State South Carolina B9. Base Flood Elevation(s) (Zone AO, use Base Flood Depth) 7
a) Square foo b) Number of c) Total net an d) Engineered 31. NFIP Commun HORRY COUNTY 4. Map/Panel Number 6051 C 0679	permanent florea of flood opening SI (450104) B5. Suffix H	bed garage	INSURANCE RATE B2. County HORRY B7. FIRM Panel Effective/ Revised Date 08-23-1999	a 1.0 foot above adjaced in E MAP (FIRM) INF Name B8. Flood Zone(s) AE	ORMATION B3. State South Carolina B9. Base Flood Elevation(s) (Zone AO, use Base Flood Depth) 7
a) Square foo b) Number of c) Total net an d) Engineered 1. NFIP Commun IORRY COUNTY 1. Map/Panel Number 1051 C 0679 10. Indicate the	permanent florea of flood opening Name & C 450104 B5. Suffix H source of the le FIRM	bed garage	INSURANCE RATE B2. County HORRY B7. FIRM Panel Effective/ Revised Date 08-23-1999	a 1.0 foot above adjaction in Information Information in Information Information Information Information Information Information Information Information Information Inform	ORMATION B3. State South Carolina B9. Base Flood Elevation(s) (Zone AO, use Base Flood Depth) 7
a) Square foo b) Number of c) Total net an d) Engineered 11. NFIP Commun IORRY COUNTY 1. Map/Panel Number 1051 C 0679 110. Indicate the	permanent florea of flood opening SI and the second opening SI and the	bed garage	B7. FIRM Panel Effective/ Revised Date 08-23-1999 INSURANCE RATE B2. County HORRY B7. FIRM Panel Effective/ Revised Date 08-23-1999 In (BFE) data or base rmined Other/So	1.0 foot above adjudy in EMAP (FIRM) INF (Name B8. Flood Zone(s) AE flood depth entered urce:	ORMATION B3. State South Carolina B9. Base Flood Elevation(s) (Zone AO, use Base Flood Depth) 7 in Item B9:

ELEVATION CERTIFICATE

OMB No. 1660-0008 Expiration Date: November 30, 2018

		orresponding information from		FOR I	NSURANC	CE COMPANY US	
85 HARBOUR VIEW DE		Suite, and/or Bldg. No.) or P.	O. Route and Box No.	Policy	Number:		
City State ZIP Code MYRTLE BEACH South Carolina 29579				Comp	Company NAIC Number		
	SECTION C - B	UILDING ELEVATION INFO	RMATION (SURVEY	REQUIR	ED)		
C2. Elevations - Zones	ertificate will be req A1–A30, AE, AH, A a–h below accordi	Construction Drawings* uired when construction of the A (with BFE), VE, V1–V30, V ng to the building diagram spe	e building is complete.	R/AF AR	VA1-A30	hed Construction AR/AH, AR/AO. meters.	
	-	elevations in items a) through					
		8 Other/Source:	ii) below.				
		st be the same as that used for	or the BFE.				
						easurement used.	
		ment, crawlspace, or enclosur	e floor)	18.7	× feet	meters	
b) Top of the next	2 - 1			29.2	★ feet	meters	
c) Bottom of the lo	west horizontal stru	ctural member (V Zones only)		N/A	feet	meters	
d) Attached garage	e (top of slab)			18.7	X feet	meters	
e) Lowest elevation of machinery or equipment servicing the building (Describe type of equipment and location in Comments)			18.6		meters		
f) Lowest adjacent	(finished) grade ne	ext to building (LAG)		18.0	X feet	meters	
g) Highest adjacen	t (finished) grade n	ext to building (HAG)	-	18.4	X feet	meters	
h) Lowest adjacent grade at lowest elevation of deck or stairs, including structural support				18.4	★ feet	meters	
	SECTION D - S	SURVEYOR, ENGINEER, O	R ARCHITECT CERT	IFICATIO	N		
statement may be punis	ion on this Certifica hable by fine or imp	by a land surveyor, engineer, the represents my best efforts prisonment under 18 U.S. Coo ovided by a licensed land surv	to interpret the data ava le, Section 1001.	ailable, I u	nderstand	vation information that any false if attachments.	
Certifier's Name F. WILLIAM FAIREY, IV		License Numb SC PLS 27446					
Title LICENSED LAND SURV Company Name SPARTINA LAND SURV	/EYOR	SUPLS 21441			P	lace	
Address 602 MAIN STREET	- CINIO					lere	
City		State South Carolina	ZIP Code 29526		74.	Hell-thin	
Signature C.W.J.	- POT	Date 01-24-2019	Telephone (843) 340-0285	Ext.			
Copy all pages of this Ele	vation Certificate an	d all attachments for (1) comm	unity official, (2) insurance	æ agent/co	ompany, an	d (3) building own	
A8 & A9 - GROUND LEV SECTION B FLOOD ZO	/EL IS GARAGE W NE PER CURREN' M PANEL 45051 C IS NAVD 1988 +1'		L N REFERENCED SECT ONE TO AE-13 (NAVD 1	TION. 1988 DATI	UM)		

BUILDING PHOTOGRAPHS

ELEVATION CERTIFICATE

See Instructions for Item A6.

OMB No. 1660-0008 Expiration Date: November 30, 2018

IMPORTANT: In these spaces, cop	A. FOR INSURANCE COMPANY USE	
Building Street Address (including A 485 HARBOUR VIEW DRIVE	nd Box No. Policy Number:	
City MYRTLE BEACH	State ZIP Code South Carolina 29579	Company NAIC Number

If using the Elevation Certificate to obtain NFIP flood insurance, affix at least 2 building photographs below according to the instructions for Item A6. Identify all photographs with date taken; "Front View" and "Rear View"; and, if required, "Right Side View" and "Left Side View." When applicable, photographs must show the foundation with representative examples of the flood openings or vents, as indicated in Section A8. If submitting more photographs than will fit on this page, use the Continuation Page.




Photo One Caption FRONT

Clear Photo One




Photo Tw

Photo Two Caption SIDE RIGHT

Clear Photo Two

BUILDING PHOTOGRAPHS

ELEVATION CERTIFICATE

Continuation Page

OMB No. 1660-0008 Expiration Date: November 30, 2018

	se spaces, copy the c	FOR INSURANCE COMPANY USE			
Building Street Address (including Apt., Unit, Suite, and/or Bldg. No.) or P.O. Route and Box No. 485 HARBOUR VIEW DRIVE				Policy Number:	
City MYRTLE BEACH		State South Carolina	ZIP Code 29579	Company NAIC Number	

If submitting more photographs than will fit on the preceding page, affix the additional photographs below. Identify all photographs with: date taken; "Front View" and "Rear View"; and, if required, "Right Side View" and "Left Side View." When applicable, photographs must show the foundation with representative examples of the flood openings or vents, as indicated in Section A8.




Photo Three Caption SIDE LEFT

Clear Photo Three



Photo Four Caption REAR

Clear Photo Four