76513

U.S. DEPARTMENT OF HOMELAND SECURITY Federal Emergency Management Agency National Flood Insurance Program

0×845-9-18

OMB No. 1660-0008 Expiration Date: November 30, 2018

ELEVATION CERTIFICATE Important: Follow the instructions on pages 1–9.

Copy all pages of this	Elevation Ce	rtificate and all attachr	ments for	r (1) community of	ficial, (2) insurance a	agent/compar	ny, and (3) building owner.	
SECTION A - PROPERTY INFORMATION						FOR INSURANCE COMPANY USE		
A1. Building Owner's Name Bobby C Moore II						Policy Number:		
A2. Building Stree Box No. 2298 Big Landing	/	cluding Apt., Unit, Suit	te, and/o	r Bldg. No.) or P.(D. Route and	Company I	NAIC Number:	
City Little River	/	- 12 - CARMON TRANSPORT		State South Caroli	na	ZIP Code 29566	/	
A3. Property Desi Lot 2, Big Landing		nd Block Numbers, Ta 1-0137	ax Parcel	l Number, Legal D	Description, etc.)			
A4 Building Use	e.g., Residen	tial, Non-Residential,	Addition	, Accessory, etc.)	Residential			
A5. Latitude/Long	itude: Lat. 33	3-53-00.42	Long. 7	8-35-22.67	Horizontal Datu	m: 🗌 NAD	1927 🔀 NAD 1983	
A6. Attach at leas	t 2 photograp	hs of the building if the	e Certific	ate is being used	to obtain flood insu	rance.		
A7. Building Diagr	am Number	1B						
A8. For a building	with a crawls	pace or enclosure(s):	/	-				
a) Square for	tage of crawl	space or enclosure(s)	N	A sq ft			-	
b) Number of	permanent flo	ood openings in the cr	awlspac	e or enclosure(s)	within 1.0 foot abov	e adjacent gr	ade N/A	
c) Total net a	rea of flood op	penings in A8.b _N	As	iq in			,	
d) Engineered	flood openin	gs? 🗌 Yes 🗷 N	No /					
A9 For a building	with an attach	ned garage:						
a) Square for	tage of attach	ed garage 826	5 / 1	sq ft		/		
		ood openings in the at	tached o	arage within 1.0	foot above adiacent	grade A	10	
		penings in A9.b		sq in			/ <u>p</u>	
			/	oq m				
d) Engineered	i noou openin	gs? ∐Yes ⊠N	40					
	SE	CTION B - FLOOD I	NSURA	NCE RATE MAI	P (FIRM) INFORM	ATION		
B1. NFIP Commun Horry County 4501		ommunity Number		B2. County Nam Horry	ne		B3. State South Carolina	
B4. Map/Panel Number 45051C 0439	B5. Suffix	B6. FIRM Index Date 09/17/2003	Ef	IRM Panel ffective/ evised Date /1999	B8. Flood Zone(s	(Zo	se Flood Elevation(s) ne AO, use Base od Depth) 12	
400010 0100	1		00/20			-		
/		Base Flood Elevation	17 (A) (A)		depth entered in Iter	n B9:		
B11. Indicate elev	ation datum u	sed for BFE in Item B	9: 🗙 N	GVD 1929	NAVD 1988 🗌 O	ther/Source:		
B12. Is the buildin	g located in a	Coastal Barrier Reso	urces Sy	stem (CBRS) are	a or Otherwise Prot	ected Area (OPA)? 🗌 Yes 🖂 No	
Designation	Date:	□	CBRS	ΟΡΑ				

~		513		
ELEVATION CERTIFICATE		MLOVIZZ	OMB No. 166 Expiration Da	60-0008 ate: November 30, 2018
IMPORTANT: In these spaces, copy the correspond	tion A.	FOR INSUR	ANCE COMPANY USE	
Building Street Address (including Apt., Unit, Suite, and 2298 Big Landing Dr.				
	State ZIP South Carolina 2956	Code	Company N/	AIC Number
SECTION C - BUILDING	ELEVATION INFORMAT	TION (SURVE	Y REQUIRED)	
*A new Elevation Certificate will be required when C2. Elevations – Zones A1–A30, AE, AH, A (with BFI Complete Items C2.a–h below according to the b Benchmark Utilized: SCVRS Network	E), VE, V1–V30, V (with Bl uilding diagram specified i Vertical Datum:	ng is complete FE), AR, AR/A n Item A7. In I 1929	AR/AE, AR/A1-A	in shed Construction 30, AR/AH, AR/AO. nter meters.
Indicate elevation datum used for the elevations i	, , ,	w.		
✓ ⊠ NGVD 1929 □ NAVD 1988 □ Oth				
Datum used for building elevations must be the s				e measurement used. eet
b) Top of the next higher floor			× fe	
 Bottom of the lowest horizontal structural men 	abor (1/ Zapas aplu)	N/A		
 Attached garage (top of slab) 	iber (v Zones only)		4 × fe	
 e) Lowest elevation of machinery or equipment s (Describe type of equipment and location in C 	servicing the building	17.4		
	a section of the sect	17	2X fe	eet
 g) Highest adjacent (finished) grade next to build b) Lowest adjacent grade at lowest elevation of a structural support 		17.4		
SECTION D - SURVEYO	R. ENGINEER, OR ARC	HITECT CER	RTIFICATION	
This certification is to be signed and sealed by a land I certify that the information on this Certificate represe statement may be punishable by fine or imprisonment	surveyor, engineer, or arcl nts my best efforts to inter	hitect authorize	ed by law to certify	
Were latitude and longitude in Section A provided by a	a licensed land surveyor?	XYes 🗌	No Check	here if attachments.
Certifier's Name	License Number			\sim
Barry W. Suggs	25438		and a start of the	1
Title P.L.S.	/		/	
Company Name Crescent Moon land Surveying Inc.	V		4	Place Seal Here
Address 3099 Ino Dr.		216	K	ACIC
City Loris	State South Carolina	ZIP Code 29569		Market State
Signature	Date 05/07/2018	Telephone (843) 716-60	021	
Copy all pages of this Elevation Certificate and all attach	ments for (1) community off	ficial, (2) insura	ance agent/company	, and (3) building owner.
Comments (including type of equipment and location, C2e; A/C unit located on the left side of dwelling.	per C2(e), if applicable)			

-

		7 5513 5.8.2018			
· ELEVATION CERTIFICATE		RMLOUI22	OMB No. 1660- Expiration Date:	0008 November 30, 2018	
IMPORTANT: In these spaces, copy the correspondences	ponding information f	rom Section A.	FOR INSURAN	FOR INSURANCE COMPANY USE	
Building Street Address (including Apt., Unit, Suite 2298 Big Landing Dr./	e, and/or Bldg. No.) or F	P.O. Route and Box No.	Policy Number:		
City Little River	State // South Carolina	ZIP Code 29566	Company NAIC	Number	
SECTION E – BUILDIN FOR	G ELEVATION INFOR ZONE AO AND ZONE		IOT REQUIRED)		
For Zones AO and A (without BFE), complete Iter complete Sections A, B,and C. For Items E1–E4, enter meters.	ns E1–E5. If the Certific use natural grade, if av	ate is intended to supp ailable. Check the mea	ort a LOMA or LOMF surement used. In Pu	R-F request, uerto Rico only,	
E1. Provide elevation information for the following the highest adjacent grade (HAG) and the low			ether the elevation is	above or below	
 a) Top of bottom floor (including basement, crawlspace, or enclosure) is 		feet 🗌 n	neters above or	below the HAG.	
b) Top of bottom floor (including basement, crawlspace, or enclosure) is			neters 🗌 above or		
E2. For Building Diagrams 6–9 with permanent fl the next higher floor (elevation C2.b in	ood openings provided	_	_		
the diagrams) of the building is E3. Attached garage (top of slab) is	· · · · · · · · · · · · · · · · · · ·		neters above or	below the HAG.	
E4. Top of platform of machinery and/or equipme servicing the building is	ent	☐ feet ☐ n	neters above or	below the HAG.	
E5. Zone AO only: If no flood depth number is av floodplain management ordinance?	vailable, is the top of the s	bottom floor elevated i vn. The local official m	n accordance with th nust certify this inform	e community's nation in Section G.	
SECTION F - PROPERTY		S REPRESENTATIVE	CERTIFICATION		
The property owner or owner's authorized represe community-issued BFE) or Zone AO must sign he	ere. The statements in S	Sections A, B, and E for Sections A, B, and E are	or Zone A (without a e correct to the best o	FEMA-issued or of my knowledge.	
Property Owner or Owner's Authorized Represen	tative's Name				
Address	C	ity	State South Carolina	ZIP Code	
Signature	D	ate	Telephone		
Comments					
a second a s					
1.2.1					
			Check	here if attachments.	

v

				7651	3
				3 018 evi22 OMB No. 1660-0008	
ELEVATION			Change and	and a street	Expiration Date: November 30, 2018
IMPORTANT: In		FOR INSURANCE COMPANY USE			
2298 Big Landing	and the second sec	aing Apt., Unit, Suit	e, and/or Bldg. No.) or	P.O. Route and Box	No. Policy Number:
City Little River	/		State South Carolina	ZIP Code 29566	Company NAIC Number
		SECTION	G - COMMUNITY IN	FORMATION (OPTIC	ONAL)
Sections A, B, C	(or E), and G	rized by law or ordi of this Elevation C erto Rico only, ente	ertificate. Complete th	e community's floodp e applicable item(s) a	lain management ordinance can complete and sign below. Check the measurement
engine	er, or archite	ection C was taker ct who is authorized its area below.)	from other documenta by law to certify eleva	ation that has been s ation information. (Inc	igned and sealed by a licensed surveyor, licate the source and date of the elevation
or Zon	e AO.		666.0		a FEMA-issued or community-issued BFE)
G3. The fo	llowing inform	ation (Items G4–G	10) is provided for com	nmunity floodplain ma	anagement purposes.
G4. Permit Num	ber	(35. Date Permit Issue	d	G6. Date Certificate of Compliance/Occupancy Issued
			3.3.		
G7. This permit	has been iss	ued for:	New Construction	Substantial Improven	nent
G8. Elevation o of the build	f as-built lowe	est floor (including b	easement)		feet meters Datum
G9. BFE or (in 2	Zone AO) dep	oth of flooding at the	e building site:		feet meters Datum
G10. Community	/'s design floo	d elevation:			i feet i meters Datum
Local Official's N	ame		1994	Title	
Community Nam	e			Telephone	
Signature				Date	
Comments (inclu	ding type of e	quipment and locat	ion, per C2(e), if appli	cable)	
					Check here if attachments.

ELEVATION CERTIFICATE

7 .

BUILDING PHOTOGRAPHS

See Instructions for Item A6.

76513 5-8-2015 2005 2 OMB No. 1660-0008 Expiration Date: November 30, 2018

 IMPORTANT: In these spaces, copy the corresponding information from Section A.
 FOR INSURANCE COMPANY USE

 Building Street Address (including Apt., Unit, Suite, and/or Bldg. No.) or P.O. Route and Box No.
 Policy Number:

 2298 Big Landing Dr.
 State
 ZIP Code
 Company NAIC Number

 Little River
 South Carolina
 29566
 Company NAIC Number

If using the Elevation Certificate to obtain NFIP flood insurance, affix at least 2 building photographs below according to the instructions for Item A6. Identify all photographs with date taken; "Front View" and "Rear View"; and, if required, "Right Side View" and "Left Side View." When applicable, photographs must show the foundation with representative examples of the flood openings or vents, as indicated in Section A8. If submitting more photographs than will fit on this page, use the Continuation Page.



Photo One Caption Front View 5/4/2018




Photo Two Caption Rear View 5/4/2018

ELEVATION CERTIFICATE

BUILDING PHOTOGRAPHS

Continuation Page

-8-2018 mLcU12Z OMB No. 1660-0008 Expiration Date: November 30, 2018

IMPORTANT: In	these spaces, copy t	FOR INSURANCE COMPANY USE Policy Number:		
Building Street A 2298 Big Landing	ddress (including Apt.			
City	/	State	ZIP Code	Company NAIC Number
Little River		South Carolina	29566	

If submitting more photographs than will fit on the preceding page, affix the additional photographs below. Identify all photographs with: date taken; "Front View" and "Rear View"; and, if required, "Right Side View" and "Left Side View." When applicable, photographs must show the foundation with representative examples of the flood openings or vents, as indicated in Section A8.




Photo One Caption Right Side View 5/4/2018




Photo Two Caption Left Side View 5/4/2018