

U.S. DEPARTMENT OF HOMELAND SECURITY Federal Emergency Management Agency National Flood Insurance Program

OMB No. 1660-0008 Expiration Date: November 30, 2022

# ELEVATION CERTIFICATE Important: Follow the instructions on pages 1–9.

Copy all pages of this Elevation Certificate and all attachments for (1) community official, (2) insurance agent/company, and (3) building owner.

	SECT	TION A - PROPERTY	INFORM	MATION		FOR IN	SURANCE COMPANY USE
A1. Building Owner's Image Investments In						Policy !	Number:
A2. Building Street A Box No. Site #5210 East Sand	1400	cluding Apt., Unit, Suit	te, and/or	Bldg. No.) o	r P.O. Route and	Compa	ny NAIC Number:
City Myrtle Beach				State South Ca	arolina	ZIP Co. 29575	de
Autority and the property of the property of the party of	1	nd Block Numbers, Ta #5210, TMS #192-82			The state of the s	tc.)	
A4. Building Use (e.	g., Residen	tial, Non-Residential,	Addition,	Accessory,	etc.) Residenti	al	
	photograph	hs of the building if the	Latin T	s° 57' 23.9" V ate is being u	V. 100 St. C.	al Datum: No	AD 1927 🔀 NAD 1983
A7. Building Diagram		bace or anclosure(s):					
A8. For a building wi		space or enclosure(s):			140.00 sq ft		
	100	ood openings in the cr	-	or enclosure		t above adjacer	nt grade N/A
c) Total net area		The state of the s		N/A sq ir	Mark at the		3.4
		gs? ☐ Yes ☒ N	No.				
			The section				
A9. For a building wit				NI/A og fi	Upday State		
a) Square footag				N/A sq ft			
		ood openings in the at	ttached ga			jacent grade N	<u>/A</u>
c) Total net area	of flood op	enings in A9.b		N/A sq	in		
d) Engineered fl	ood openin	gs? ☐ Yes ☒ N	No				
	SE	CTION B - FLOOD	INSURA	NCE RATE	MAP (FIRM) INI	ORMATION	
B1. NFIP Community				B2. County			B3. State
Horry County		450104	-	Horry	A Property of		South Carolina
Number	B5. Suffix	B6. FIRM Index Date	Effe	M Panel ctive/ rised Date 999	B8. Flood Zone(s)		od Elevation(s) ), use Base Flood Depth)
		Base Flood Elevation Community Deter				d in Item B9:	
TIO FIGURE	Z TIKW	Community Deter	mined [				-chi Prissiphinini
B11. Indicate elevati	on datum u	ised for BFE in Item B	39: 🗵 NO	GVD 1929	☐ NAVD 1988	Other/Sou	rce:
B12. Is the building	located in a	Coastal Barrier Resc	ources Sy	stem (CBRS	) area or Otherwi	se Protected Ar	ea (OPA)? Yes X No
Designation Da	ate:		CBRS	☐ OPA			
		With the same of t					

#### **ELEVATION CERTIFICATE**

OMB No. 1660-0008
Expiration Date: November 3

MPORTANT: In these spaces, copy the corresponding information from Section A.  Building Street Address (including Apt., Unit, Suite, and/or Bldg. No.) or P.O. Route and Box No.  Site #5210 East Sandlapper Drive				FOR INSURANCE COMPANY US Policy Number:		
yrtle Beach	South Carolina 295	575			- Secretary	
SECTION C - BUILD	ING ELEVATION INFORMA	TION (SURVEY R	EQUIR	ED)		
C1. Building elevations are based on: Co *A new Elevation Certificate will be required	nstruction Drawings*		uction*	X Finish	ned Construction	
<ol> <li>Elevations – Zones A1–A30, AE, AH, A (wit Complete Items C2.a–h below according to</li> </ol>	the building diagram specified	in Item A7. In Puer				
Benchmark Utilized: SCCC 5210B	Vertical Datum					
Indicate elevation datum used for the elevat		ow.				
		DEE				
Datum used for building elevations must be	the same as that used for the	DI L.	Ch	eck the me	easurement used	
a) Top of bottom floor (including basement,	crawlspace, or enclosure floo	r)	16.1	X feet	meters	
b) Top of the next higher floor			26.1	X feet	meters	
c) Bottom of the lowest horizontal structura	I member (V Zones only)		N/A	X feet	meters	
d) Attached garage (top of slab)			N/A	X feet	meters	
e) Lowest elevation of machinery or equipm (Describe type of equipment and location)	nent servicing the building in Comments)	X	18.0	X feet	meters	
f) Lowest adjacent (finished) grade next to	building (LAG)		14.3	X feet	meters	
g) Highest adjacent (finished) grade next to	building (HAG)	100	15.2	X feet	meters	
h) Lowest adjacent grade at lowest elevation		7				
structural support	or door or ordino, moraling	_	N/A	× feet	meters	
SECTION D - SURY	/EYOR, ENGINEER, OR AR	CHITECT CERTIF	ICATIO	N		
This certification is to be signed and sealed by a certify that the information on this Certificate restatement may be punishable by fine or imprisor	presents my best efforts to inte nment under 18 U.S. Code, Se	erpret the data availantion 1001.	able. I u	nderstand	that any false	
Were latitude and longitude in Section A provide	d by a licensed land surveyor?	? ∐Yes ⊠No	×	Check her	e if attachments	
Certifier's Name	License Number	antinimanna.		- retititi	quinne -	
ra Hardwick	25085	TH CAROLINA		HINTH C	AROLA	
Title Professional Engineer	Miller C	00	THE PARTY OF	S A STEE	SIUNA	
Company Name		NELSON L	HILL		ace	
Nelson L. Hardwick & Associates, Inc.		HARDWICK &		No.	ga y	
Address PO Box 15909		No. 1033	NO MANAGE	A P	aca ea	
City Surfside Beach	State South Carolina	ZIP Code		HA	ROVA	
Signature	Date 09-18-2021	Telephone (843) 238-1142	Ext.			
Copy all pages of this Elevation Certificate and all	attachments for (1) community	official, (2) insurance	agent/c	ompany, a	nd (3) building ow	
Comments (including type of equipment and local) A8(a) & C2(a) refer to a nonstructural, unfinise C2(e) refers to the water heater located in the	ned storage enclosure.	2				

# **ELEVATION CERTIFICATE**

OMB No. 1660-0008 Expiration Date: November 30, 2022

IMPORTANT: In the	nese spaces, copy the corresponding information fron	n Section A.	FOR INSURANCE COMPANY USE
Building Street Add Site #5210 East Sa	dress (including Apt., Unit, Suite, and/or Bldg. No.) or P.O andlapper Drive	. Route and Box No.	Policy Number:
City Myrtle Beach	State South Carolina	ZIP Code 29575	Company NAIC Number
	SECTION E – BUILDING ELEVATION INFORMATION FOR ZONE AO AND ZONE A		OT REQUIRED)
	A (without BFE), complete Items E1–E5. If the Certificate A, B,and C. For Items E1–E4, use natural grade, if availa		
the highest adjace a) Top of botto	tion information for the following and check the appropriat ljacent grade (HAG) and the lowest adjacent grade (LAG) tom floor (including basement,		
b) Top of botto	e, or enclosure) istom floor (including basement, e, or enclosure) is	feet   me	
E2. For Building Di	Diagrams 6–9 with permanent flood openings provided in Ser floor (elevation C2.b in	Section A Items 8 and/	/or 9 (see pages 1–2 of Instructions),
	of the building is	feet   me	
	m of machinery and/or equipment		
E5. Zone AO only:	: If no flood depth number is available, is the top of the bo	ottom floor elevated in	7.1
	SECTION F – PROPERTY OWNER (OR OWNER'S	DEDDESENTATIVE)	CERTIFICATION
The property owner community-issued	er or owner's authorized representative who completes Se BFE) or Zone AO must sign here. The statements in Sec	ections A, B, and E for	Zone A (without a FEMA-issued or
Property Owner or	Owner's Authorized Representative's Name		
Address	City	Aug.	State ZIP Code
Signature	Date		Telephone
Comments			
			☐ Check here if attachments.

## **ELEVATION CERTIFICATE**

OMB No. 1660-0008 Expiration Date: November 30, 2022

IMPORTANT: In these spaces, copy the corre	esponding information from Se	ection A.	FOR INSURANCE COMPANY USE
Building Street Address (including Apt., Unit, St. Site #5210 East Sandlapper Drive	uite, and/or Bldg. No.) or P.O. Ro	oute and Box No.	Policy Number:
City Myrtle Beach		Code 575	Company NAIC Number
SECTIO	N G - COMMUNITY INFORMA	TION (OPTIONAL)	
The local official who is authorized by law or on Sections A, B, C (or E), and G of this Elevation used in Items G8–G10. In Puerto Rico only, en	Certificate. Complete the applic ter meters.	able item(s) and sign	below. Check the measurement
G1. The information in Section C was take engineer, or architect who is authoriz data in the Comments area below.)			
G2. A community official completed Section Zone AO.	on E for a building located in Zo	ne A (without a FEMA	A-issued or community-issued BFE)
G3. The following information (Items G4–	G10) is provided for community	floodplain manageme	ent purposes.
G4. Permit Number	G5. Date Permit Issued		Date Certificate of compliance/Occupancy Issued
G7. This permit has been issued for:	New Construction  Substan	tial Improvement	
G8. Elevation of as-built lowest floor (including of the building:	g basement)	feet	meters Datum
G9. BFE or (in Zone AO) depth of flooding at	the building site:	feet	meters Datum
G10. Community's design flood elevation:	· .	feet	meters Datum
Local Official's Name	Title		
Community Name	Teleph	one	
Signature	Date	7	
Comments (including type of equipment and lo	cation, per C2(e), if applicable)		
1 Pr 1			
			1
			☐ Check here if attachments.

## **BUILDING PHOTOGRAPHS**

OMB No. 1660-0008

Expiration Date: November 30, 2022

#### **ELEVATION CERTIFICATE**

See Instructions for Item A6.

IMPORTANT: In these spaces, copy the corresponding information from Section A.  Building Street Address (including Apt., Unit, Suite, and/or Bldg. No.) or P.O. Route and Box No.  Site #5210 East Sandlapper Drive			FOR INSURANCE COMPANY USE Policy Number:	
City	State		Company NAIC Number	
Myrtle Beach	South Carolina	29575		

If using the Elevation Certificate to obtain NFIP flood insurance, affix at least 2 building photographs below according to the instructions for Item A6. Identify all photographs with date taken; "Front View" and "Rear View"; and, if required, "Right Side View" and "Left Side View." When applicable, photographs must show the foundation with representative examples of the flood openings or vents, as indicated in Section A8. If submitting more photographs than will fit on this page, use the Continuation Page.




Photo One

**Photo One Caption** Front View 09-18-2021






Photo Two

Photo Two Caption Rear View

09-18-2021

Clear Photo Two

# BUILDING PHOTQGRAPHS Continuation Page

#### **ELEVATION CERTIFICATE**

OMB No. 1660-0008 Expiration Date: November 30, 2022

IMPORTANT: In these spaces, c	FOR INSURANCE COMPANY US			
Building Street Address (including Site #5210 East Sandlapper Drive	Apt., Unit, Suite, and/or Bldg. No.) or F	P.O. Route and Box No.	Policy Number:	
City	State	ZIP Code	Company NAIC Number	
Myrtle Beach	South Carolina	29575		

If submitting more photographs than will fit on the preceding page, affix the additional photographs below. Identify all photographs with: date taken; "Front View" and "Rear View"; and, if required, "Right Side View" and "Left Side View." When applicable, photographs must show the foundation with representative examples of the flood openings or vents, as indicated in Section A8.



Photo Three

Photo Three Caption Left Side View

09-18-2021

Clear Photo Three




Photo Four

Photo Four Caption Right Side View

09-18-2021

Clear Photo Four