#### U.S. DEPARTMENT OF HOMELAND SECURITY Federal Emergency Management Agency National Flood Insurance Program

OMB No. 1660-0008 Expiration Date: November 30, 2022

1344.50	
5-12.22	

Important: Follow the instructions on pages 1-9. 2-12-22 MZ6 Copy all pages of this Elevation Certificate and all attachments for (1) community official, (2) insurance agent/company, and (3) building owner. SECTION A - PROPERTY INFORMATION FOR INSURANCE COMPANY USE A1. Building Owner's Name Policy Number: Linsey Debruhl Building Street Address (including Apt., Unit, Suite, and/or Bldg. No.) or P.O. Route and A2. Company NAIC Number: Box No. 6001 South Kings Highway Site #B-6 City State ZIP Code Myrtle Beach South Carolina 29576 A3. Property Description (Lot and Block Numbers, Tax Parcel Number, Legal Description, etc.) Site #B-6 Ocean Lakes Campground, PIN#45913010107, TMS#192-81-02-006 A4. Building Use (e.g., Residential, Non-Residential, Addition, Accessory, etc.) Residential A5. Latitude/Longitude: Lat. 33° 37' 14.6" N Long, 78° 57' 28.6" W Horizontal Datum: NAD 1927 X NAD 1983 A6. Attach at least 2 photographs of the building if the Certificate is being used to obtain flood insurance. 6 A7. Building Diagram Number A8. For a building with a crawlspace or enclosure(s): a) Square footage of crawlspace or enclosure(s) 140.00 sq ft b) Number of permanent flood openings in the crawlspace or enclosure(s) within 1.0 foot above adjacent grade 2 c) Total net area of flood openings in A8.b 260.00 sq in d) Engineered flood openings? Yes X No A9. For a building with an attached garage: N/A sq ft a) Square footage of attached garage b) Number of permanent flood openings in the attached garage within 1.0 foot above adjacent grade N/A c) Total net area of flood openings in A9.b N/A sq in d) Engineered flood openings? 
Yes X No SECTION B - FLOOD INSURANCE RATE MAP (FIRM) INFORMATION B1. NFIP Community Name & Community Number B2. County Name B3. State South Carolina 450104 Horry Horry County B9. Base Flood Elevation(s) (Zone AO, use Base Flood Depth) B6. FIRM Index **B7. FIRM Panel** B8. Flood B4. Map/Panel B5. Suffix Date Effective/ Zone(s) Number **Revised Date** 13 12-16-2021 AE 45051C0802 K 12-16-2021 B10. Indicate the source of the Base Flood Elevation (BFE) data or base flood depth entered in Item B9: FIS Profile X FIRM Community Determined Other/Source: B11. Indicate elevation datum used for BFE in Item B9: NGVD 1929 X NAVD 1988 Other/Source: B12. Is the building located in a Coastal Barrier Resources System (CBRS) area or Otherwise Protected Area (OPA)? 🗌 Yes 🔀 No CBRS OPA Designation Date:

ELEVATION CERTIFICATE

FEMA Form 086-0-33 (12/19)

Replaces all previous editions.

Form Page 1 of 6

ELEVATION CERTIFICATE			10	DMB No. 1660 Expiration Date	-0008 e: November 30, 2022
IMPORTANT: In these spaces, copy the corre				FOR INSURAI	NCE COMPANY USE
Building Street Address (including Apt., Unit, Su 6001 South Kings Highway Site #B-6	ite, and/or Bldg. No.) or P.O. Ro	oute and B	ox No.	Policy Number	n.
City Myrtle Beach		P Code 576		Company NAI	C Number
	NG ELEVATION INFORMATI R ZONE AO AND ZONE A (W			REQUIRED)	
For Zones AO and A (without BFE), complete Ite complete Sections A, B,and C. For Items E1–E4 enter meters.					
<ul> <li>E1. Provide elevation information for the followi the highest adjacent grade (HAG) and the I</li> <li>a) Top of bottom floor (including basement</li> </ul>	owest adjacent grade (LAG).	oxes to sho	ow whether	the elevation is	s above or below
crawlspace, or enclosure) is	42. 	🗌 feet	meters	above o	r 🗌 below the HAG.
<li>b) Top of bottom floor (including basement crawlspace, or enclosure) is</li>		[] feet	meters	above o	r 🗌 below the LAG.
E2. For Building Diagrams 6–9 with permanent the next higher floor (elevation C2.b in	flood openings provided in Sect	ion A Item	s 8 and/or 9	(see pages 1-	-2 of Instructions),
the diagrams) of the building is		_ feet	meters	above o	r below the HAG.
E3. Attached garage (top of slab) is		feet	meters	above o	r below the HAG.
E4. Top of platform of machinery and/or equipm servicing the building is	nent	feet	meters	above o	r below the HAG.
E5. Zone AO only: If no flood depth number is a floodplain management ordinance?					ne community's nation in Section G.
SECTION F - PROPERT	Y OWNER (OR OWNER'S REF	RESENT	ATIVE) CER	RTIFICATION	
The property owner or owner's authorized repre community-issued BFE) or Zone AO must sign h	sentative who completes Section here. The statements in Section	ns A, B, an s A, B, and	d E for Zon	e A (without a ect to the best	FEMA-issued or of my knowledge.
Property Owner or Owner's Authorized Represe	ntative's Name				
Address	City		Stat	e	ZIP Code
Signature	Date		Tele	ephone	
Comments					
				Check	here if attachments.
FEMA Form 086-0-33 (12/19)	Replaces all previous edit	ions.			Form Page 3 of 6

## **ELEVATION CERTIFICATE**

# **BUILDING PHOTOGRAPHS**

See Instructions for Item A6.

OMB No. 1660-0008 Expiration Date: November 30, 2022

IMPORTANT: In these spaces, c	FOR INSURANCE COMPANY US		
Building Street Address (including 6001 South Kings Highway Site #	Policy Number:		
City	State	ZIP Code	Company NAIC Number
Myrtle Beach	South Carolina	29576	

If using the Elevation Certificate to obtain NFIP flood insurance, affix at least 2 building photographs below according to the instructions for Item A6. Identify all photographs with date taken; "Front View" and "Rear View"; and, if required, "Right Side View" and "Left Side View." When applicable, photographs must show the foundation with representative examples of the flood openings or vents, as indicated in Section A8. If submitting more photographs than will fit on this page, use the Continuation Page.





Photo One Caption Front View

5-10-2022

Clear Photo One



ELEVATION CERTIFICATE				OMB No. 1660-0008 Expiration Date: November 30, 202		
MPORTANT: In these spaces, copy the	FOR INSURANCE COMPANY US					
Building Street Address (including Apt., 001 South Kings Highway Site #B-6	Policy Numbe	r:				
CityStateZIP CodeMyrtle BeachSouth Carolina29576				Company NAIC Number		
SECTION C	- BUILDING ELEVATION INFORMA	TION (SURVEY F	REQUIRED)			
C1. Building elevations are based on:	Construction Drawings*	ilding Under Constr	ruction* X Fi	nished Construction		
*A new Elevation Certificate will b	e required when construction of the build	ding is complete.				
	AH, A (with BFE), VE, V1–V30, V (with coording to the building diagram specified B Vertical Datum	I in Item A7. In Puer				
	the elevations in items a) through h) bel					
NGVD 1929 X NAVD	States in the state of the second states in the sec	<b>U</b> W.				
	s must be the same as that used for the	BFE.				
			Check the	measurement used.		
a) Top of bottom floor (including	basement, crawlspace, or enclosure floo	r)	8.5 × fee	et 🗌 meters		
b) Top of the next higher floor			18.7 × fee	et 🗌 meters		
c) Bottom of the lowest horizonta	I structural member (V Zones only)		N/A X fee	et 🗌 meters		
d) Attached garage (top of slab)			N/A X fee	et 🗌 meters		
<ul> <li>e) Lowest elevation of machinery (Describe type of equipment a</li> </ul>	or equipment servicing the building nd location in Comments)		16.5 🗙 fee	et 🗌 meters		
f) Lowest adjacent (finished) gra	de next to building (LAG)		7.7 × fee	et 🗌 meters		
g) Highest adjacent (finished) gra	ade next to building (HAG)		8.1 × fee	et 🔲 meters		
<ul> <li>h) Lowest adjacent grade at lowe structural support</li> </ul>	est elevation of deck or stairs, including		N/A 🖂 fee	et 🗌 meters		
SECTION	D - SURVEYOR, ENGINEER, OR AF	CHITECT CERTIF	FICATION			
I certify that the information on this Ce	ealed by a land surveyor, engineer, or an rtificate represents my best efforts to into pr imprisonment under 18 U.S. Code, Se	erpret the data avail	by law to certify e lable. I understar	levation information.		
Were latitude and longitude in Section	A provided by a licensed land surveyor	Yes XNo		ere if attachments.		
Certifier's Name	License Number	MARCH CAROLA	HTTH	CAROLIN		
Ira Hardwick	25085	500	1 1150 gibi	ESSIONAL		
Title Professional Engineer		HARDWICK &	Million Service	025085		
Company Name Nelson L. Hardwick & Associates, Inc.		No. 1033	The state	AbaN		
Address PO Box 15909		ATE OF AUTHOR	Sun annun	A CON CONTRACT		
City	State	ZIP Code	-	20		
Surfside Beach	South Carolina	29587				
Signature	Date 05-10-2022	Telephone (843) 238-1142	Ext.			
Copy all pages of this Elevation Certifica	ate and all attachments for (1) community	3	agent/company.	and (3) building own		
	nt and location, per C2(e), if applicable) , unfinished storage enclosure.					
MA Form 086-0-33 (12/19)	Replaces all previous edit	ions.		Form Page 2		

ELI	EVATION CERTIFICATE			OMB No. 1660-0008 Expiration Date: November 30, 2022	
MP	ORTANT: In these spaces, copy the	corresponding information f	rom Section A.	FOR INSURANCE COMPANY US	
	Iding Street Address (including Apt., Ur 11 South Kings Highway Site #B-6	it, Suite, and/or Bldg. No.) or F	P.O. Route and Box No.	p. Policy Number:	
CityStateZIP CodeMyrtle BeachSouth Carolina29576			Company NAIC Number		
	SE	CTION G - COMMUNITY INF	ORMATION (OPTION	AL)	
Sec	e local official who is authorized by law ctions A, B, C (or E), and G of this Elev ed in Items G8–G10. In Puerto Rico onl	ation Certificate. Complete the	community's floodplai applicable item(s) and	n management ordinance can complete I sign below. Check the measurement	
<b>31</b> .		horized by law to certify elevati		ed and sealed by a licensed surveyor, ate the source and date of the elevation	
32.	A community official completed or Zone AO.	Section E for a building located	I in Zone A (without a	FEMA-issued or community-issued BFE)	
33.	The following information (Items	G4–G10) is provided for comr	nunity floodplain mana	igement purposes.	
<u>34</u> .	Permit Number	G5. Date Permit Issued		36. Date Certificate of Compliance/Occupancy Issued	
37.	This permit has been issued for:	New Construction S	ubstantial Improvemer	ot	
68.	Elevation of as-built lowest floor (incl of the building:	uding basement)	Ē	feet [] meters Datum	
<b>3</b> 9.	BFE or (in Zone AO) depth of floodin	g at the building site:	[	feet imeters Datum	
G1(	<ol> <li>Community's design flood elevation:</li> </ol>			feet imeters Datum	
.00	al Official's Name		Title	34 1	
Cor	nmunity Name	٢	elephone		
Sigi	nature	t	Date		
Cor	mments (including type of equipment ar	nd location, per C2(e), if applica	able)		
				Check here if attachments	

### **ELEVATION CERTIFICATE**

### **BUILDING PHOTOGRAPHS**

**Continuation Page** 

OMB No. 1660-0008 Expiration Date: November 30, 2022

IMPORTANT: In these spaces, c	FOR INSURANCE COMPANY US		
Building Street Address (including 6001 South Kings Highway Site #	Policy Number:		
City	State	ZIP Code	Company NAIC Number
Myrtle Beach	South Carolina	29576	25

If submitting more photographs than will fit on the preceding page, affix the additional photographs below. Identify all photographs with: date taken; "Front View" and "Rear View"; and, if required, "Right Side View" and "Left Side View." When applicable, photographs must show the foundation with representative examples of the flood openings or vents, as indicated in Section A8.




Photo Three Caption Left Side View

