U.S. DEPARTMENT OF HOMELAND SECURITY Federal Emergency Management Agency National Flood Insurance Program

FEMA Form 086-0-33 (12/19)

121921 2433 0,2022 6/1/22 OMB No. 1660-0008 Expiration Date: November 30, 2022

ELEVATION CERTIFICATE

Important: Follow the instructions on pages 1-9.

Copy all pages of this Elevation Certificate and all attachments for (1) community official, (2) insurance agent/company, and (3) building owner.

SECTION A - PROPERTY INFORMATION				FOR INSU	RANCE COMPANY USE		
					Policy Nun	iber:	
A2. Building Street Address (including Apt., Unit, Suite, and/or Bldg. No.) or P.O. Route and Box No. 205 BOARD LANDING CIRCLE					Company I	NAIC Number:	
City	City State ZIP Co					ZIP Code	
A3. Property Des		and Block Numbers, 7		Number, Le	Control in the Control of the Control of the	29529 etc.)	
		ntial, Non-Residentia				TIAI	
		3 53' 49.06"		53' 55.06"			1927 NAD 1983
A6. Attach at leas	st 2 photograp	ohs of the building if t	he Certifica	te is being	used to obtain flo	od insurance.	· ·
A7. Building Diag	ram Number	18					
		space or enclosure(s)	5				
07/2 (5		Ispace or enclosure(s		Na.	NA sq ft		- Su - SW-6
	Design St	ood openings in the o			e(s) within 1.0 foo	ot above adjacent gr	ade NA
		penings in A8.b		NA sqi	n		
d) Engineere	d flood openir	ngs? 🗌 Yes 🖾	No				
A9. For a building	with an attack	ned garage:					
a) Square foo	otage of attack	ned garage		450+- sq f	t		
b) Number of	permanent flo	ood openings in the a	attached gar	rage within	1.0 foot above ac	djacent grade NA	
c) Total net a	rea of flood o	penings in A9.b		NA so	in		
d) Engineere	d flood opening	gs? Yes 🖾	No				
	SI	CTION B - FLOOD	INSURAN	CE RATE	MAP (FIRM) IN	FORMATION	
B1. NFIP Commu	nity Name & C	Community Number	1	B2. County	Name		B3. State
HORRY COUNTY 450104				HORRY			South Carolina
B4. Map/Panel Number	B5. Suffix	B6. FIRM Index Date	B7. FIRM Effect Revis	42 4	B8. Flood Zone(s)	B9. Base Flood E (Zone AO, us	Elevation(s) te Base Flood Depth)
45051C0395	К	12-16-2021	12-16-20)21	AE	16.0	
☐ FIS Profi	le FIRM vation datum a		mined D B9: NG ources Sys	Other/Sol VD 1929 tem (CBRS	Irce:	Other/Source:	OPA)? □ Yes ☒ No
Designation	Date:		CBRS [] OPA			
FEMA Form 086-0-3	3 (12/19)		Replaces al	previous	editions.		Form Page 1 of 6

Lor 36 SBS

ELEVATION CERTIFICATE

121921 OMB No. 1660-0008 Expiration Date: November 30, 2022

IMPORTANT: In these spaces, copy the corresponding information from Section A.			
Building Street Address (including Apt., Unit, Suite, and/or Bldg. No.) or P.O. Route and Box No. 205 BOARD LANDING CIRCLE			
State ZIP Code CONWAY South Carolina 29529			
South Carolina 29	529		
NG ELEVATION INFORMA	TION (SURVEY F	REQUIRED)	
		ruction* Finished Construction	
he building diagram specified	I in Item A7. In Pue	R/AE, AR/A1-A30, AR/AH, AR/AO. rto Rico only, enter meters.	
Thomas - Angular -	2)		
and a second	ow.		
	DEE		
ne same as that used for the	BFE.	Check the measurement used.	
crawispace, or enclosure floo	r)	33.8 feet meters	
•		NA feet meters	
member (V Zones only)		NA feet meters	
	(A	33.4 🛛 feet 🗌 meters	
ent servicing the building		32.0 🔀 feet 🗌 meters	
		28.7 Feet meters	
)	33.0 ★ feet ☐ meters	
	87		
i of deck or stairs, including	S	28.7 feet meters	
EYOR, ENGINEER, OR AF	CHITECT CERTIF	FICATION	
resents my best efforts to into	erbret the data avail	by law to certify elevation information. lable. I understand that any false	
by a licensed land surveyor	Yes No	☐ Check here if attachments.	
License Number			
License Number L-12236		TH CARO	
		STH CAROLL	
		CO ROFESSION TO THE LAND THE CARDINATE OF THE CARDINATE O	
		L-12236	
		L-12236	
	ZIP Code	L-12236	
L-12236	ZIP Code 28470	L-12236 X	
L-12236 State		L-12236 SURVED LAND BURNED LAND SURVED LAN	
State North Carolina Date 5-25-2022	28470 Telephone 910 754 4477	Ext.	
State North Carolina Date 5-25-2022 ttachments for (1) community	28470 Telephone 910 754 4477	Ext.	
State North Carolina Date 5-25-2022	28470 Telephone 910 754 4477	SURVE SURVE OF LE	
State North Carolina Date 5-25-2022 ttachments for (1) community	28470 Telephone 910 754 4477	Ext.	
State North Carolina Date 5-25-2022 ttachments for (1) community	28470 Telephone 910 754 4477	Ext.	
	State ZIF South Carolina 29 NG ELEVATION INFORMAN Instruction Drawings* But when construction of the build a BFE), VE, V1–V30, V (with be building diagram specified Vertical Datum ons in items a) through h) belong the same as that used for the crawlspace, or enclosure floor member (V Zones only) ent servicing the building in Comments) building (LAG) building (LAG) building (HAG) of deck or stairs, including EYOR, ENGINEER, OR AR and surveyor, engineer, or arresents my best efforts to interest under 18 U.S. Code, Se by a licensed land surveyor?	State ZIP Code South Carolina 29529 NG ELEVATION INFORMATION (SURVEY Formulation Drawings* Building Under Construction Drawings* Building is complete. BFE), VE, V1–V30, V (with BFE), AR, AR/A, AF the building diagram specified in Item A7. In Puer Vertical Datum: NAVD 1988 Ons in items a) through h) below. Other/Source: The same as that used for the BFE. Crawlspace, or enclosure floor) member (V Zones only) ent servicing the building in Comments) building (LAG) building (HAG) n of deck or stairs, including EYOR, ENGINEER, OR ARCHITECT CERTIFICATION OF ARCHITECT CERTIFICA	

ELEVATION CERTIFICATE

OMB No. 1660-0008 Expiration Date: November 30, 2022

121921

FOR INSURANCE COMPANY USE IMPORTANT: In these spaces, copy the corresponding information from Section A. Building Street Address (including Apt., Unit, Suite, and/or Bldg. No.) or P.O. Route and Box No. Policy Number: 205 BOARD LANDING CIRCLE City State ZIP Code Company NAIC Number CONWAY 29529 South Carolina SECTION E - BUILDING ELEVATION INFORMATION (SURVEY NOT REQUIRED)
FOR ZONE AO AND ZONE A (WITHOUT BFE) For Zones AO and A (without BFE), complete Items E1-E5. If the Certificate is intended to support a LOMA or LOMR-F request, complete Sections A, B, and C. For Items E1-E4, use natural grade, if available. Check the measurement used. In Puerto Rico only, E1. Provide elevation information for the following and check the appropriate boxes to show whether the elevation is above or below the highest adjacent grade (HAG) and the lowest adjacent grade (LAG). a) Top of bottom floor (including basement, crawlspace, or enclosure) is __ feet meters above or below the HAG. b) Top of bottom floor (including basement, ☐ feet ☐ meters ☐ above or ☐ below the LAG. crawlspace, or enclosure) is E2. For Building Diagrams 6-9 with permanent flood openings provided in Section A Items 8 and/or 9 (see pages 1-2 of Instructions), the next higher floor (elevation C2.b in _ ☐ feet ☐ meters ☐ above or ☐ below the HAG. the diagrams) of the building is ☐ feet ☐ meters ☐ above or ☐ below the HAG. E3. Attached garage (top of slab) is E4. Top of platform of machinery and/or equipment ☐ feet ☐ meters ☐ above or ☐ below the HAG. servicing the building is E5. Zone AO only: If no flood depth number is available, is the top of the bottom floor elevated in accordance with the community's floodplain management ordinance? Yes No Unknown. The local official must certify this information in Section G. SECTION F - PROPERTY OWNER (OR OWNER'S REPRESENTATIVE) CERTIFICATION The property owner or owner's authorized representative who completes Sections A, B, and E for Zone A (without a FEMA-issued or community-issued BFE) or Zone AO must sign here. The statements in Sections A, B, and E are correct to the best of my knowledge. Property Owner or Owner's Authorized Representative's Name **ZIP Code** City State Address Telephone Date Signature Comments

Check here if attachments.

ELEVATION CERTIFICATE

OMB No. 1660-0008 Expiration Date: November 30, 2022

IMPORTANT: In these spaces, copy the corr	FOR INSURANCE COMPANY USE		
Building Street Address (including Apt., Unit, S 205 BOARD LANDING CIRCLE	Policy Number:		
City	State South Carolina	ZIP Code 29529	Company NAIC Number
SECTION	ON G - COMMUNITY INFO	RMATION (OPTIONAL)	
The local official who is authorized by law or of Sections A, B, C (or E), and G of this Elevation used in Items G8-G10. In Puerto Rico only, er G1. The information in Section C was takengineer, or architect who is authorized.	n Certificate. Complete the a nter meters. sen from other documentation	applicable item(s) and sig	and sealed by a licensed surveyor,
G2. A community official completed Sector Zone AO.	ion E for a building located	in Zone A (without a FEN	MA-issued or community-issued BFE)
G3. The following information (Items G4-	-G10) is provided for comm	unity floodplain managen	nent purposes.
G4. Permit Number	G5. Date Permit Issued	G6.	Date Certificate of Compliance/Occupancy Issued
G7. This permit has been issued for:	New Construction Su	bstantial Improvement	
G8. Elevation of as-built lowest floor (including of the building:	g basement)	fee	t meters Datum
G9. BFE or (in Zone AO) depth of flooding at	the building site:	fee	t meters Datum
G10. Community's design flood elevation:		fee	t meters Datum
Local Official's Name	Ti	tle	
Community Name	Te	elephone	
Signature	Da	ate	7 ,
Comments (including type of equipment and loa	cation, per C2(e), if applical	ble)	
_ ^			
-			
			Check here if attachments.

BUILDING PHOTOGRAPHS

See Instructions for Item A6.

OMB No. 1660-0008 Expiration Date: November 30, 2022

ELEVATION CERTIFICATE

IMPORTANT: In these spaces,	FOR INSURANCE COMPANY USE		
Building Street Address (including Apt., Unit, Suite, and/or Bldg. No.) or P.O. Route and Box No. 205 BOARD LANDING CIRCLE			Policy Number:
City	State	ZIP Code	Company NAIC Number
CONWAY	South Carolina	29529	2 3 4 4

If using the Elevation Certificate to obtain NFIP flood insurance, affix at least 2 building photographs below according to the instructions for Item A6. Identify all photographs with date taken; "Front View" and "Rear View"; and, if required, "Right Side View" and "Left Side View." When applicable, photographs must show the foundation with representative examples of the flood openings or vents, as indicated in Section A8. If submitting more photographs than will fit on this page, use the Continuation Page.




Photo One Caption FRONT VIEW 5-25-2022




Photo Two Caption REAR VIEW 5-25-2022

FEMA Form 086-0-33 (12/19)

Replaces all previous editions.

Form Page 5 of 6

BUILDING PHOTOGRAPHS

OMB No. 1660-0008 Expiration Date: November 30, 2022

ELEVATION CERTIFICATE	Continuation	Expiration Date: November 30, 2022	
IMPORTANT: In these spaces, copy the corr	FOR INSURANCE COMPANY USE Policy Number:		
Building Street Address (including Apt., Unit, S 205 BOARD LANDING CIRCLE			
City	State	ZIP Code	Company NAIC Number
CONWAY	South Carolina	29529	

If submitting more photographs than will fit on the preceding page, affix the additional photographs below. Identify all photographs with: date taken; "Front View" and "Rear View"; and, if required, "Right Side View" and "Left Side View." When applicable, photographs must show the foundation with representative examples of the flood openings or vents, as indicated in Section A8.




Photo Three Caption RIGHT VIEW 5-25-2022




Photo Four Caption LEFT VIEW 5-25-2022

Replaces all previous editions.

Form Page 6 of 6