## U.S. DEPARTMENT OF HOMELAND SECURITY Federal Emergency Management Agency National Flood Insurance Program

nlilis OMB No. 1660-0008 Expiration Date: November 30, 2018

97282

PU32

ELE	VATI	<b>ON CE</b>	RTIF	CATE

Important: Follow the instructions on pages 1-9.

TE	IN
-9.	11/4/19
	en en diale

1

Copy all pages of thi	s Elevation Ce	rtificate and all attach	ments for (1) commun	nity official, (2) inst	urance agent/company	y, and (3) building owner.
The second s	SEC	TION A - PROPERTY	Y INFORMATION		FOR INSUR	ANCE COMPANY USE
A1 Building Owr Terry & Wanda B			Constant De mar	and no station	Policy Numl	ber:
A2. Building Stree Box No. 6001 South Kings	GA WALL	cluding Apt., Unit, Sui 416	te, and/or Bldg. No.)	or P.O. Route and	d Company N	AIC Number:
City Myrtle Beach			State South 0	Carolina	ZIP Code 29575	tas di si
A3. Property Des Site #1416 Ocean		nd Block Numbers, T ground	ax Parcel Number, L	egal Description, (	etc.)	Alt second Nagation of the
<ul> <li>A5. Latitude/Long</li> <li>A6. Attach at leas</li> <li>A7. Building Diag</li> <li>A8. For a building</li> <li>a) Square for</li> <li>b) Number of</li> <li>c) Total net at</li> <li>d) Engineered</li> <li>A9. For a building</li> <li>a) Square for</li> <li>b) Number of</li> <li>c) Total net at</li> </ul>	gitude: Lat. <u>3</u> st 2 photograp gram Number g with a crawls otage of crawl f permanent flu area of flood o ed flood openin with an attack otage of attack f permanent flu	space or enclosure(s): space or enclosure(s bod openings in the c penings in A8.b mgs? Yes X ned garage bod openings in the a penings in A9.b	Long. 78° 57' 46.1" ne Certificate is being ) rawlspace or enclosu 140.00 sq No <u>N/A</u> sq ttached garage within <u>N/A</u> s	W Horizon used to obtain flo 140.00 sq ft re(s) within 1.0 fo in ft 1.0 foot above a	tal Datum: 🗌 NAD 1 bod insurance.	entente e che na espectadore e constantes func- centre territori centre territori
	SI	ECTION B - FLOOD	INSURANCE BATI	E MAP (FIRM) IN	FORMATION	
B1. NFIP Commu Horry County	unity Name & (	Community Number 450104	B2. Count Horry	y Name	-4	B3. State South Carolina
B4. Map/Panel Number 45051C0752	B5. Suffix H	B6. FIRM Index Date 09-17-2003	B7. FIRM Panel Effective/ Revised Date 08-23-1999	B8. Flood Zone(s) AE	B9. Base Flood E (Zone AO, us) 14	levation(s) e Base Flood Depth)
FIS Prof	file I FIRM		rmined ☐ Other/So B9: ⊠ NGVD 1929	Durce:	Other/Source:	OPA)? 🗌 Yes 🔀 No

LEVATION CERTIFICATE				tion Date: N	08 November 30, 2018
PORTANT: In these spaces, copy the corresponding information from Section A.				NSURANC	E COMPANY USE
uilding Street Address (including Apt., Unit, Suit 001 South Kings Hwy, Site #1416	e, and/or Bldg. No.) or P.O.	Route and Box No.	Policy	Number:	
ity lyrtle Beach	<ul> <li>Television vehicles and the second sec</li></ul>	ZIP Code 29575	Comp	any NAIC I	Number
SECTION C - BUILD	DING ELEVATION INFORM	ATION (SURVEY	REQUIR	ED)	ALC: NO DESCRIPTION
<ul> <li>C1. Building elevations are based on: C4.</li> <li>*A new Elevation Certificate will be required</li> <li>C2. Elevations – Zones A1–A30, AE, AH, A (will be constructed)</li> </ul>	d when construction of the bu			and the cost	ARIAH ARIAO
Complete Items C2.a-h below according to Benchmark Utilized: SCCC 5200B	the building diagram specifi	ed in Item A7. In Pue um: NGVD 1929	rto Rico	only, enter	meters.
Indicate elevation datum used for the eleva	and the second sec				
INGVD 1929 ☐ NAVD 1988 ☐		Manager Stripping			
Datum used for building elevations must be		ne BFE.	124		319 19
					asurement used.
a) Top of bottom floor (including basement	t, crawlspace, or enclosure fl	oor)	13.6	⊠ feet	meters
b) Top of the next higher floor		80	23.7	X feet	meters
c) Bottom of the lowest horizontal structura	al member (V Zones only)	00 50 to 17 2 18	N/A	X feet	meters
d) Attached garage (top of slab)			N/A	X feet	meters
<ul> <li>e) Lowest elevation of machinery or equip (Describe type of equipment and location)</li> </ul>	ment servicing the building on in Comments)	1.00	15.7	X feet	meters
f) Lowest adjacent (finished) grade next to	building (LAG)		12.0	X feet	meters
g) Highest adjacent (finished) grade next t	Charlenda and a second as	endalweigt is a	13.2	∑ feet	
<ul> <li>h) Lowest adjacent grade at lowest elevati structural support</li> </ul>	1.54.57	)	N/A	X feet	meters
	VEYOR, ENGINEER, OR	RCHITECT CERTI		_	
This certification is to be signed and sealed by a I certify that the information on this Certificate re statement may be punishable by fine or impriso Were latitude and longitude in Section A provide	a land surveyor, engineer, or presents my best efforts to i nment under 18 U.S. Code,	architect authorized I nterpret the data avai Section 1001.	by law to lable. I u	certify elev	ation information. hat any false e if attachments.
Certifier's Name	License Number			annu	annun.
Ira Hardwick	25085	antimition CAD		NUMBER	CAROLIN
Title Professional Engineer		NELSON I	min	PROFI	SSIONAL ST
Company Name Nelson L. Hardwick & Astociates, Inc.		HARDWICK & ASSOCIATES	NO	THE PROPERTY OF	eret
Address PO Box 15909	hard the second second	No. 1033		34 MA	HILLY
City Surfside Beach	State South Carolina	ZIP Gode THO 29587	8 .	mm	damme.
Signature	Date 10-31-2019	Telephone (843) 238-1142	Ext.		
Copy all pages of this Elevation Certificate and all	attachments for (1) communit	y official, (2) insurance	e agent/c	ompany, an	d (3) building owne
Comments (including type of equipment and loc 1) A8 & C2(a) refer to a non-load bearing, unfini 2) C2(e) refers to the water heater located in the	ation, per C2(e), if applicable shed storage enclosure.				

,

				1
ELEVATION CERTIFICATE			OMB No. 166 Expiration Da	0-0008 ite: November 30, 2018
MPORTANT: In these spaces, copy the corres	ponding information from	Section A.	FOR INSUR	ANCE COMPANY USE
Building Street Address (including Apt., Unit, Sui 6001 South Kings Hwy, Site #1416	te, and/or Bldg. No.) or P.O.	Route and Box No.	Policy Numb	er:
City Mustle Beach	State South Carolina	ZIP Code 29575	Company N/	AIC Number
Myrtle Beach	IG ELEVATION INFORM			
SECTION E - BOILDIN FOR	ZONE AO AND ZONE A	(WITHOUT BFE)	IOT REQUIRED	
For Zones AO and A (without BFE), complete Ite complete Sections A, B,and C. For Items E1–E4, enter meters.	ms E1–E5. If the Certificate , use natural grade, if availa	is intended to supp ble. Check the meas	ort a LOMA or LO surement used. In	MR-F request, Puerto Rico only,
E1. Provide elevation information for the followir the highest adjacent grade (HAG) and the lo a) Top of bottom floor (including basement,	owest adjacent grade (LAG).		ether the elevation	is above or below
crawlspace, or enclosure) is b) Top of bottom floor (including basement,		[] feet [] m	eters above	or below the HAG
crawlspace, or enclosure) is		feet m	eters above	or below the LAG.
E2. For Building Diagrams 6–9 with permanent	flood openings provided in S	Section A Items 8 an	d/or 9 (see pages	1-2 of Instructions),
the next higher floor (elevation C2.b in the diagrams) of the building is		feet m	eters above	or below the HAG
E3. Attached garage (top of slab) is		feet m	eters above	or below the HAG
E4. Top of platform of machinery and/or equipm	ent		stara 🗖 shava	or below the HAG
servicing the building is E5. Zone AO only: If no flood depth number is a	Contraction of the second	[] feet [] m	Contraction of the	when the state of the second
community-issued BFE) or Zone AO must sign h Property Owner or Owner's Authorized Represer		ions A, B, and E are		st of my knowledge.
Address	City		State	ZIP Code
Signature	Date		Telephone	
the state of the s				
	Children and Children	7 15 1		
Comments				
Comments	ektime at	lert in an i	n Nei steilingen s	
Comments	eithe an	(erro er ap -)		
Comments	etterne et	(e):0 -1 -0 -1	No. and	
Comments	e Roch Aller	lennor an d		
Comments		lerro en en el	· · · · · · · · · · · · · · · · · · ·	
Comments	eltranke a	lentinen ap d	1	
Comments		lento est repuest	· ·	
Comments		lentinen an d		
Comments		lent an a		
Comments		lentinen an d		
Comments			· · · · · · · · · · · · · · · · · · ·	
Comments		lentinen an		
Comments				

l

ELEVATION CERTIFICATE		OMB No. 1660-0008 Expiration Date: November 30, 2018
MPORTANT: In these spaces, copy 1	the corresponding information from Sec	
Building Street Address (including Apt. 6001 South Kings Hwy, Site #1416	, Unit, Suite, and/or Bldg. No.) or P.O. Rou	ute and Box No. Policy Number:
City Myrtle Beach	State ZIP South Carolina 295	Code Company NAIC Number 575
(194)UC,7	SECTION G - COMMUNITY INFORMAT	TION (OPTIONAL)
Sections A, B, C (or E), and G of this E used in Items G8–G10. In Puerto Rico G1.  The information in Section C	Elevation Certificate. Complete the application only, enter meters. was taken from other documentation that	unity's floodplain management ordinance can complete able item(s) and sign below. Check the measurement t has been signed and sealed by a licensed surveyor, rmation. (Indicate the source and date of the elevation
G2. A community official complete or Zone AO.	pelow.)	e A (without a FEMA-issued or community-issued BFE)
G4. Permit Number	G5. Date Permit Issued	G6. Date Certificate of Compliance/Occupancy Issued
G9. BFE or (in Zone AO) depth of floo G10. Community's design flood elevati	on:	feet meters Datum
Local Official's Name	Title	
Community Name	Telephor	ne
Signature	Date	
Comments (including type of equipmen	t and location, per C2(e), if applicable)	

.

1



1

## **BUILDING PHOTOGRAPHS**

See Instructions for Item A6.

OMB No. 1660-0008 Expiration Date: November 30, 2018

IMPORTANT: In these spaces, copy	y the corresponding information f	rom Section A.	FOR INSURANCE COMPANY USE
Building Street Address (including Ap 6001 South Kings Hwy, Site #1416	ot., Unit, Suite, and/or Bldg. No.) or F	P.O. Route and Box No.	Policy Number:
City	State	ZIP Code	Company NAIC Number
Myrtle Beach	South Carolina	29575	T (Capital States

If using the Elevation Certificate to obtain NFIP flood insurance, affix at least 2 building photographs below according to the instructions for Item A6. Identify all photographs with date taken; "Front View" and "Rear View"; and, if required, "Right Side View" and "Left Side View." When applicable, photographs must show the foundation with representative examples of the flood openings or vents, as indicated in Section A8. If submitting more photographs than will fit on this page, use the Continuation Page.





Photo One Caption Front View

**Clear Photo One** 



## **ELEVATION CERTIFICATE**

## **BUILDING PHOTOGRAPHS**

**Continuation Page** 

OMB No. 1660-0008 Expiration Date: November 30, 2018

97282

IMPORTANT: In these spaces, copy th	FOR INSURANCE COMPANY USE		
Building Street Address (including Apt., 1 6001 South Kings Hwy, Site #1416	Unit, Suite, and/or Bldg. No.) or F	O. Route and Box No.	Policy Number:
City	State	ZIP Code	Company NAIC Number
Myrtle Beach	South Carolina	29575	

If submitting more photographs than will fit on the preceding page, affix the additional photographs below. Identify all photographs with: date taken; "Front View" and "Rear View"; and, if required, "Right Side View" and "Left Side View." When applicable, photographs must show the foundation with representative examples of the flood openings or vents, as indicated in Section A8.




Photo Three Caption Right Side View 10/31/2019

 Photo Four Caption
 Rear View
 10/31/2019

FEMA Form 086-0-33 (7/15)

Clear Photo Four

**Clear Photo Three**