U.S. DEPARTMENT OF HOMELAND SECURITY Federal Emergency Management Agency National Flood Insurance Program 107984 10-30-20 1867

OMB No. 1660-0008

OMB No. 1660-0008 Expiration Date: November 30, 2022

ELEVATION CERTIFICATE

Important: Follow the instructions on pages 1–9.

Copy all pages of this Elevation Certificate and all attachments for (1) community official, (2) insurance agent/company, and (3) building owner.

SECTION A - PROPERTY INFORMATION			FOR INSUI	RANCE COMPANY USE	
A1. Building Owner's Name Policy Number:					
A2. Building Street Address (including Apt., Unit, Suite, and/or Bldg. No.) or P.O. Route and Box No. 6001 South King Hwy, Site #7006					IAIC Number:
City Myrtle Beach		State South Ca	rolina	ZIP Code 29576 —	
A3. Property Description (Lot an Site #7006 Ocean Lakes Camp		_	<u>=</u>	.)	
A4. Building Use (e.g., Residen	tial, Non-Residential, Addition	, Accessory, e	tc.) Residentia		
A5. Latitude/Longitude: Lat. 33	3° 37′ 53.0" N Long. 7	8° 57' 21.2" W	Horizontal	Datum: NAD	1927 🔀 NAD 1983
_∆6- Attach at least 2 photograp	hs of the building if the Certific	ate is being us	sed to obtain flood	insurance.	
A7. Building Diagram Number	6				
A8. For a building with a crawls	pace or enclosure(s):				
a) Square footage of crawl	space or enclosure(s)		120.00 sq ft		_
b) Number of permanent flo	ood openings in the crawlspace	e or enclosure	(s) within 1.0 foot	above adjacent gr	ade N/A
c) Total net area of flood or	penings in A8.b	N/A sq in			
d) Engineered flood opening	gs? 🗌 Yes 🗵 No				
A9. For a building with an attach	ned garage:				
a) Square footage of attached garage N/A sq ft					
b) Number of permanent flood openings in the attached garage within 1.0 foot above adjacent grade N/A					
c) Total net area of flood openings in A9.b N/A sq in					
d) Engineered flood openings? Yes No					
SECTION B - FLOOD INSURANCE RATE MAP (FIRM) INFORMATION					
B1. NFIP Community Name & C	····	B2. County N	······································	SKWATION	B3. State
Horry County	450104	Horry			South Carolina
B4. Map/Panel B5. Suffix Number	Date Effe	RM Panel ective/ vised Date	B8. Flood Zone(s)	B9. Base Flood E (Zone AO, us	Elevation(s) e Base Flood Depth)
45051C0694 H	09-17-2003 08-23-	I	AE	14	
B10 Indicate the source of the Base Flood Elevation (BFE) data or base flood depth entered in Item B9:					
B1/1. Indicate elevation datum used for BFE in Item B9: X NGVD 1929 NAVD 1988 Other/Source:					
B12. Is the building located in a Coastal Barrier Resources System (CBRS) area or Otherwise Protected Area (OPA)? 🗌 Yes 🗵 No					
Designation Date:	CBRS	□ ОРА			

ELEVATION CERTIFICATE

OMB No. 1660-0008 Expiration Date: November 30, 2022

		***************************************	Expiration Date: November 30, 2022		
IMPORTANT: In these spaces, copy the co	FOR INSURANCE COMPANY USE				
Building Street Address (including Apt., Unit, 6001 South King Hwy, Site #7006_	Suite, and/or Bldg. No.) or P.O. Rou	te and Box No.	Policy Number:		
City	State ZIP	Code	Company NAIC Number		
Myrtle Beach	South Carolina 295	76			
SECTION C - B	UILDING ELEVATION INFORMAT	TION (SURVEY R	EQUIRED)		
C1. Building elevations are based on: *A new Elevation Certificate will be red	Construction Drawings* Buil	•	uction		
_C2. Elevations – Zones A1–A30, AE, AH, ACCOMPLETE Items C2.a–h below according					
Benchmark Utilized: SCCC 5200B	Vertical Datum:	NGVD 1929 —			
Indicate elevation datum used for the e	elevations in items a) through h) belo	W.			
✓X NGVD 1929 ☐ NAVD 198	8 Other/Source:				
Datum used for building elevations mu	st be the same as that used for the E	FE.			
			Check the measurement used.		
Top of bottom floor (including base	ment, crawlspace, or enclosure floor)		16.0 🗵 feet 🗌 meters		
→ Top of the next higher floor			26.5 🔀 feet 🗌 meters		
Bottom of the lowest horizontal stru	ctural member (V Zones only)		N/A ✓ feet ☐ meters		
-स) Attached garage (top of slab)			N/A 🔀 feet 🗌 meters		
e) Lowest elevation of machinery or e (Describe type of equipment and lo	quipment servicing the building cation in Comments)		16.5 🔀 feet 🗌 meters		
Lowest adjacent (finished) grade no	·		15.1 🔀 feet 🗌 meters		
	- · · · · ·		15.8 🔀 feet 🦳 meters		
g) Highest adjacent (finished) grade n	•		13.0 Mileer Inerers		
رامل Lowest adjacent grade at lowest ele structural support	evation of deck or stairs, including		N/A 🔀 feet 🗌 meters		
SECTION D – SURVEYOR, ENGINEER, OR ARCHITECT CERTIFICATION					
This certification is to be signed and sealed by a land surveyor, engineer, or architect authorized by law to certify elevation information. I certify that the information on this Certificate represents my best efforts to interpret the data available. I understand that any false statement may be punishable by fine or imprisonment under 18 U.S. Code, Section 1001.					
Were latitude and longitude in Section A pr	ovided by a licensed land surveyor?	☐ Yes ☒ No			
Certifier's Name	License Number				
Ira Hardwick	25085		anninana de		
Title		WITH CARO	THE CAPOLITY		
Professional Engineer	, unit	500	A Septable		
Company Name	on c	/ NELSON L. \			
Nelson L. Hardwick & Associates, Inc.	· · · · · · · · · · · · · · · · · · ·	HARDWICK &			
Address		ASSOCIATES No. 1033	A Company of the Comp		
PO Box 15909		No. 7033			
City Surfside Beach	State South Carolina	2958 AU	Here HARDY STITLE		
Signature //	Date	Telephone	Ext.		
~ hthat	10-24-2020	(843) 238-1142			
Copy all pages of this Elevation Certificate an	a an attachments for (1) community of	ncial, (2) insurance	agent/company, and (3) building owner.		
Comments (including type of equipment and 1) C2(a) refers to a unfinished, non-structur 2) C2(e) refers to the A/C unit.					
,(,,	\checkmark				
FEMA Form 086-0-33 (12/19)	Replaces all previous editio	ns.	Form Page 2 of		

ELEVATION-CERTIFICATE

OMB No. 1660-0008 Expiration Date: November 30, 2022

IMPORTANT: In these spaces, copy the corresponding inform	nation from Section A	FOR INSURANCE COMPANY USE				
Building Street Address (including Apt., Unit, Suite, and/or Bldg. No.) or P.O. Route and Box No. Policy Number: Policy Number:						
City State	ZIP Code	Company NAIC Number				
Myrtle Beach South Car	olina 29576					
SECTION E – BUILDING ELEVATION INFORMATION (SURVEY NOT REQUIRED) FOR ZONE AO AND ZONE A (WITHOUT BFE)						
For Zones AO and A (without BFE), complete Items E1–E5. If the Certificate is intended to support a LOMA or LOMR-F request, complete Sections A, B,and C. For Items E1–E4, use natural grade, if available. Check the measurement used. In Puerto Rico only, enter meters.						
E1. Provide elevation information for the following and check the appropriate boxes to show whether the elevation is above or below the highest adjacent grade (HAG) and the lowest adjacent grade (LAG). a) Top of bottom floor (including basement,						
crawlspace, or enclosure) is b) Top of bottom floor (including basement,	fee	et meters above or below the HAG.				
crawlspace, or enclosure) is	fee	et meters above or below the LAG.				
E2. For Building Diagrams 6–9 with permanent flood openings provided in Section A Items 8 and/or 9 (see pages 1–2 of Instructions), the next higher floor (elevation C2.b in						
the diagrams) of the building is	fee	et meters above or below the HAG.				
E3. Attached garage (top of slab) is	fee	et meters above or below the HAG.				
E4. Top of platform of machinery and/or equipment servicing the building is		et meters above or below the HAG.				
E5. Zone AO only: If no flood depth number is available, is the top of the bottom floor elevated in accordance with the community's floodplain management ordinance? Yes No Unknown. The local official must certify this information in Section G.						
SECTION F - PROPERTY OWNER (OR	OWNER'S REPRESEN	TATIVE) CERTIFICATION				
The property owner or owner's authorized representative who completes Sections A, B, and E for Zone A (without a FEMA-issued or community-issued BFE) or Zone AO must sign here. The statements in Sections A, B, and E are correct to the best of my knowledge.						
Property Owner or Owner's Authorized Representative's Name						
Address	City	State ZIP Code				
Signature	Date	Telephone				
Comments						
		Check here if attachments.				

ELEVATION CERTIFICATE

OMB No. 1660-0008 Expiration Date: November 30, 2022

IMPORTANT: In these spaces, copy the corr	FOR INSURANCE COMPANY USE				
Building Street Address (including Apt., Unit, S 6001 South King Hwy, Site #7006	No. Policy Number:				
City	State ZIP Code	Company NAIC Number			
Myrtle Beach	South Carolina 29576				
SECTION G - COMMUNITY INFORMATION (OPTIONAL)					
The local official who is authorized by law or ordinance to administer the community's floodplain management ordinance can complete Sections A, B, C (or E), and G of this Elevation Certificate. Complete the applicable item(s) and sign below. Check the measurement used in Items G8–G10. In Puerto Rico only, enter meters.					
G1. The information in Section C was taken from other documentation that has been signed and sealed by a licensed surveyor, engineer, or architect who is authorized by law to certify elevation information. (Indicate the source and date of the elevation data in the Comments area below.)					
G2. A community official completed Section E for a building located in Zone A (without a FEMA-issued or community-issued BFE) or Zone AO.					
G3. The following information (Items G4-	-G10) is provided for community floodplain mai	nagement purposes.			
G4. Permit Number	G5. Date Permit Issued	G6. Date Certificate of Compliance/Occupancy Issued			
G7. This permit has been issued for:	New Construction Substantial Improvement	ent			
G8. Elevation of as-built lowest floor (including of the building:	g basement)[feet meters Datum			
G9. BFE or (in Zone AO) depth of flooding at the building site:		feet meters Datum			
G10. Community's design flood elevation:		feet meters Datum			
Local Official's Name	Title				
Community Name	Telephone				
Signature	Date				
Comments (including type of equipment and lo	cation, per C2(e), if applicable)				
3 3)	,,,,,,,,,,,,,,,,,,,,,,,,,,,,,,,,,,,,,,,				
EEMA Form 096 0 22 (42)(10)	Deplement of the second of the	Check here if attachments.			

BUILDING PHOTOGRAPHS

ELEVATION-CERTIFICATE

See Instructions for Item A6.

OMB No. 1660-0008 Expiration Date: November 30, 2022

IMPORTANT: In these spaces, copy the corresponding information from Section A. FOR INSURANCE COMPANY USE Building Street Address (including Apt., Unit, Suite, and/or Bldg. No.) or P.O. Route and Box No. Policy Number: 6001 South King Hwy, Site #7006 City State ZIP Code -Company NAIC Number Myrtle Beach South Carolina 29576

If using the Elevation Certificate to obtain NFIP flood insurance, affix at least 2 building photographs below according to the instructions for Item A6. Identify all photographs with date taken; "Front View" and "Rear View"; and, if required, "Right Side View" and "Left Side View." When applicable, photographs must show the foundation with representative examples of the flood openings or vents, as indicated in Section A8. If submitting more photographs than will fit on this page, use the Continuation Page.



Photo One Caption Front View

10-24-2020

Clear Photo One




Photo Two Caption Left Side View

10-24-2020

Clear Photo Two

FEMA Form 086-0-33 (12/19)

Replaces all previous editions.

Form Page 5 of 6

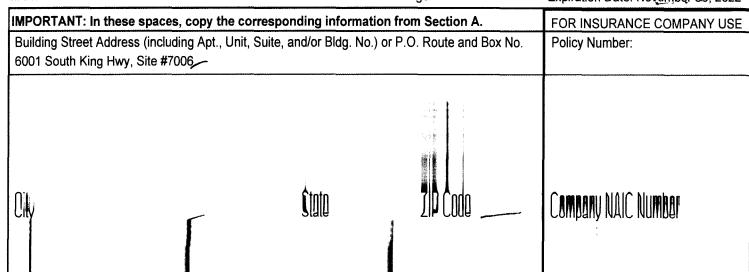
BUILDING PHOTOGRAPHS

ELEVATION CERTIFICATE

Myrtle Beach

Continuation Page

OMB No. 1660-0008 Expiration Date: November 30, 2022



If submitting more photographs than will fit on the preceding page, affix the additional photographs below. Identify all photographs with: date taken; "Front View" and "Rear View"; and, if required, "Right Side View" and "Left Side View." When applicable, photographs must show the foundation with representative examples of the flood openings or vents, as indicated in Section A8.


South Carolina

29576



10-24-2020 Photo Three Caption Rear View

Clear Photo Three



FEMA Form 086-0-33 (12/19)

Replaces all previous editions.

Form Page 6 of 6