## U.S. DEPARTMENT OF HOMELAND SECURITY Federal Emergency Management Agency National Flood Insurance Program

1

	TION	CEDT	ILICA	TE
ELEVA		LEKI	IFICA	

Important: Follow the instructions on pages 1-9.

OMB No. 1660-0008 Expiration Date: November 30, 2018

1 7/

1/	Lay	1.1	
11	01	Ne	1 11
W	V.	171	1-11
	10		10

1

	Copy all pages of this Elevatio	on Certificate and all attachments	for (1) community	official, (2) ins	surance agent/company,	and (3) building owner.
--	---------------------------------	------------------------------------	-------------------	-------------------	------------------------	-------------------------

SECTION A - PROPERTY	NFORMATION	F	OR INSURANCE COMPANY US
A1. Building Owner's Name PAMELA T. MACKIE & LESSBI CASTANEDA		P	Policy Number:
A2. Building Street Address (including Apt., Unit, Suite, Box No. 3571 REAVIS LANE	, and/or Bldg. No.) or P.C	D. Route and C	Company NAIC Number:
City MYRTLE BEACH	State South Carolin		IP Code 9579
A3. Property Description (Lot and Block Numbers, Tax LOT 26, PHASE 2-B, WHISPERING PINES PIN#427-		escription, etc.)	/
A4. Building Use (e.g., Residential, Non-Residential, A	ddition, Accessory, etc.)	RESIDENTIAL	
A5. Latitude/Longitude: Lat. 33.710375	ong78.958672	Horizontal Datum:	NAD 1927 X NAD 1983
A6. Attach at least 2 photographs of the building if the	Certificate is being used	- to obtain flood insuran	ice.
A7. Building Diagram Number 5			
A8. For a building with a crawlspace or enclosure(s):	1		
a) Square footage of crawlspace or enclosure(s)	0 sq ft		
b) Number of permanent flood openings in the cra	wispace or enclosure(s)	within 1.0 foot above a	adiacent grade
c) Total net area of flood openings in A8.b 0	/		
d) Engineered flood openings?	<u></u>		
	,		
A9. For a building with an attached garage:	/		/
a) Square footage of attached garage0	sq ft		
b) Number of permanent flood openings in the atta	ached garage within 1.0 f	oot above adjacent gra	ade 0
c) Total net area of flood openings in A9.b	0 sq in		
d) Engineered flood openings?			
SECTION B - FLOOD IN	ISURANCE RATE MAR	P (FIRM) INFORMAT	ION
B1. NFIP Community Name & Community Number HORRY COUNTY, 450104	B2. County Nam HORRY		B3. State South Carolina
B4. Map/Panel B5. Suffix B6. FIRM Index	B7. FIRM Panel	B8. Flood Zone(s)	B9. Base Flood Elevation(s)
Number Date	Effective/ Revised Date		(Zone AO, use Base Flood Depth)
45051C0679 H 09/17/2003	08/23/1999	AE	14
B10. Indicate the source of the Base Flood Elevation (I	BFE) data or base flood o	depth entered in Item I	39:
FIS Profile X FIRM Community Determ			
	ined U Other/Source:		
B11. Indicate elevation datum used for BFE in Item B9	_ /	IAVD 1988 🔲 Othe	er/Source:
B11. Indicate elevation datum used for BFE in Item B9 B12. Is the building located in a Coastal Barrier Resou	: 🛛 NGVD 1920 🗌 N		
B12. Is the building located in a Coastal Barrier Resou	: 🛛 NGVD 1920 🗌 N		

ELEVATION CERTIFICATE	OMB No. 1660-0008 Expiration Date: November 30, 2018		
MPORTANT: In these spaces, cop	FOR INSURANCE COMPANY USE		
Building Street Address (including Ap 3571 REAVIS LANE	ot., Unit, Suite, and/or Bldg. No.) or P.O. Ron	ute and Box No.	Policy Number:
City MYRTLE BEACH	State ZIP South Carolina 295	Code 79	Company NAIC Number
SECTION	C - BUILDING ELEVATION INFORMA	TION (SURVEY F	REQUIRED
C2. Elevations - Zones A1-A30, A	II be required when construction of the build E, AH, A (with BFE), VE, V1–V30, V (with B according to the building diagram specified	FE), AR, AR/A, AF	R/AE, AR/A1-A30, AR/AH, AR/AO. rto Rice only, enter meters.
	for the elevations in items a) through h) belo	ow.	
<ul> <li>a) Top of bottom floor (includi</li> <li>b) Top of the next higher floor</li> <li>c) Bottom of the lowest horizor</li> <li>d) Attached garage (top of slate)</li> <li>e) Lowest elevation of maching (Describe type of equipment</li> <li>f) Lowest adjacent (finished)</li> <li>g) Highest adjacent (finished)</li> <li>h) Lowest adjacent grade at leastructural support</li> </ul> SECTION This certification is to be signed and logitude in Section of the lowest adjacent of the structure	antal structural member (V Zones only) ab) hery or equipment servicing the building ht and location in Comments) grade next to building (LAG) grade next to building (HAG) bowest elevation of deck or stairs, including <b>DN D – SURVEYOR, ENGINEER, OR AR</b> d sealed by a land surveyor, engineer, or and <i>Certificate represents my best efforts to inte</i> the or imprisonment under 18 U.S. Code, Sec tion A provided by a licensed land surveyor?	<ul> <li>16. 48</li> <li>N/A</li> <li>N/A</li> <li>N/A</li> <li>17. 22</li> <li>13. 33</li> <li>13. 51</li> <li>14. 31</li> <li>CHITECT CERTINE</li> <li>chitect authorized to rpret the data availation 1001.</li> </ul>	by law to certify elevation information.
Certifier's Name ERIC N. WILSON Title REGISTERED LAND SURVEYOR Company Name ROBERT A. WARNER & ASSOCI/ Address	9/	/	ONAL LANO
726 8TH AVENUE NORTH City MYRTLE BEACH	State South Carolina	ZIP Code 29577	N. WILSON
Signature	Date 10/20/16 ficate and all attachments for (1) community of	Telephone (843) 626-6662	a agent/company, and (3) building own
Comments (including type of equip HVAC IS THE LOWEST EQUIPME ITEM C2.h, FRONT STAIR WAS C	ment and location, per C2(e), if applicable) NT SERVICING THE STRUCTURE. HVAC ONSTRUCTED INDEPENDENT OF THE S DUNDED BY PERFORATED VINYL BREAK	STAND WAS INS TRUCTURE.	TALLED SEPT, 29, 2016.
JOB No. 160334	in the		and the second second
EMA Form 086-0-33 (7/15)	Replaces all previous edition	ons.	Form Page 2 o

ĩ

ELEVATION CERTIFICATE		OMB No. 1660-0008 Expiration Date: November 30, 2018		
MPORTANT: In these spaces, copy	the corresponding information f	rom Section A.	FOR INSUR	ANCE COMPANY USE
Building Street Address (including Apt 3571 REAVIS LANE	t., Unit, Suite, and/or Bldg. No.) or F	P.O. Route and Box No	Policy Numb	per:
City	State	ZIP Code	Company N	AIC Number
MYRTLE BEACH	South Carolina	29579	1.1.1.1.1.1.1	and the second
SECTION E	- BUILDING ELEVATION INFOR FOR ZONE AO AND ZONE	RMATION (SURVEY E A (WITHOUT BFE)	NOT REQUIRED	
For Zones AO and A (without BFE), c complete Sections A, B,and C. For Ite enter meters.	omplete Items E1–E5. If the Certific ms E1–E4, use natural grade, if av	cate is intended to suppailable. Check the mea	oort a LOMA or LO asurement used. In	MR-F request, Puerto Rico only,
a) Top of bottom floor (including	) and the lowest adjacent grade (L/	AG).		_
crawlspace, or enclosure) is b) Top of bottom floor (including	basement			or below the HAG.
crawlspace, or enclosure) is		feet	meters 🗌 above	or below the LAG.
E2. For Building Diagrams 6–9 with p the next higher floor (elevation C		in Section A Items 8 a		
the diagrams) of the building is	· · · · · · · · · · · · · · · · · · ·	[] feet []	meters 🗌 above	e or below the HAG.
E3. Attached garage (top of slab) is		[] feet []	meters above	or below the HAG.
E4. Top of platform of machinery and servicing the building is	l/or equipment	feet 🗌	meters 🗌 above	or below the HAG.
E5. Zone AO only: If no flood depth r floodplain management ordinance	number is available, is the top of the e? Yes No Unknow	bottom floor elevated wn. The local official i	in accordance with must certify this inf	n the community's ormation in Section G.
SECTION	PROPERTY OWNER (OR OWNER			N
				the second se
The property owner or owner's author community-issued BFE) or Zone AO	rized representative who completes must sign here. The statements in \$	Sections A, B, and E Sections A, B, and E a	for Zone A (without re correct to the be	t a FEMA-issued or st of my knowledge.
Property Owner or Owner's Authorize	d Representative's Name	And And		
Address	C	City	State	ZIP Code
Signature	C	Date	Telephone	
Comments				
1				
				als have if attachments

ELEVATION CERTIFICATE			OMB No. 1660-0008 Expiration Date: November 30, 2018
MPORTANT: In these spaces, copy th	FOR INSURANCE COMPANY USE		
Building Street Address (including Apt., 3571 REAVIS LANE	Unit, Suite, and/or Bldg. No.) or F	P.O. Route and Box No.	Policy Number:
City MYRTLE BEACH	State South Carolina	ZIP Code 29579	Company NAIC Number
5	SECTION G - COMMUNITY INF	ORMATION (OPTIONAL	L)
The local official who is authorized by la Sections A, B, C (or E), and G of this El- used in Items G8–G10. In Puerto Rico of	evation Certificate. Complete the		
G1. The information in Section C v engineer, or architect who is a data in the Comments area be	uthorized by law to certify elevat	tion that has been signed ion information. (Indicate	d and sealed by a licensed surveyor, a the source and date of the elevation
G2. A community official complete or Zone AO.	d Section E for a building located	d in Zone A (without a FE	EMA-issued or community-issued BFE)
G3. The following information (Iter	ns G4–G10) is provided for comr	munity floodplain manage	ement purposes.
G4. Permit Number	G5. Date Permit Issued	Ge	<ol> <li>Date Certificate of Compliance/Occupancy Issued</li> </ol>
G7. This permit has been issued for:	New Construction S	ubstantial Improvement	
G8. Elevation of as-built lowest floor (ir of the building:	ncluding basement)	[	eet 🗌 meters Datum
G9. BFE or (in Zone AO) depth of flood	ding at the building site:	[fi	eet meters Datum
G10. Community's design flood elevation	in:	[	eet in meters Datum
Local Official's Name		Title	
Community Name		Telephone	
Signature		Date	
Comments (including type of equipment	and location, per C2(e), if applic	able)	
			Check here if attachments.

## ELEVATION CERTIFICATE

## **BUILDING PHOTOGRAPHS**

See Instructions for Item A6.

OMB No. 1660-0008 Expiration Date: November 30, 2018

MPORTANT: In these spaces, cop	FOR INSURANCE COMPANY USE Policy Number:		
Building Street Address (including A 3571 REAVIS LANE			
City	State	ZIP Code	Company NAIC Number
MYRTLE BEACH	South Carolina	29579	

If using the Elevation Certificate to obtain NFIP flood insurance, affix at least 2 building photographs below according to the instructions for Item A6. Identify all photographs with date taken; "Front View" and "Rear View"; and, if required, "Right Side View" and "Left Side View." When applicable, photographs must show the foundation with representative examples of the flood openings or vents, as indicated in Section A8. If submitting more photographs than will fit on this page, use the Continuation Page.




Photo One Caption FRONT




Photo Two Caption REAR

FEMA Form 086-0-33 (7/15)

Replaces all previous editions.

## **BUILDING PHOTOGRAPHS**

Continuation Page

OMB No. 1660-0008 Expiration Date: November 30, 2018

	- 5-			
IMPORTANT: In these spaces, copy the corresponding information from Section A.				
Building Street Address (including Apt., Unit, Suite, and/or Bldg. No.) or P.O. Route and Box No. 3571 REAVIS LANE				
State	ZIP Code	Company NAIC Number		
South Carolina	29579			
	nit, Suite, and/or Bldg. No.) or F State	nit, Suite, and/or Bldg. No.) or P.O. Route and Box No. State ZIP Code		

If submitting more photographs than will fit on the preceding page, affix the additional photographs below. Identify all photographs with: date taken; "Front View" and "Rear View"; and, if required, "Right Side View" and "Left Side View." When applicable, photographs must show the foundation with representative examples of the flood openings or vents, as indicated in Section A8.




Photo One Caption RIGHT SIDE

**ELEVATION CERTIFICATE** 



Photo Two Caption LEFT SIDE

FEMA Form 086-0-33 (7/15)