U.S. DEPARTMENT OF HOMELAND SECURITY Federal Emergency Management Agency National Flood Insurance Program

78742 51262 6122118

OMB No. 1660-0008 Expiration Date: November 30, 2018

5-18

ELEVATION CERTIFICATE Important: Follow the instructions on pages 1–9.

Copy all pages of this Elevation Certificate and all attachments for (1) community official, (2) insurance agent/company, and (3) building owner.

	SEC	TION A - PROPERT	Y INFOR	MATION	Sec. Sec	FOR INSU	RANCE COMPANY USE
A1. Building Owne Edgar T. Redfearn						Policy Num	iber:
A2. Building Stree Box No. 1545 Neptune Roa	/	cluding Apt., Unit, Sui	ite, and/o	or Bldg. No.) c	or P.O. Route and	Company I	NAIC Number:
City Myrtle Beach	/			State South C	arolina	ZIP Code 29575	/
A3. Property Desc Site #1545 Ocean		nd Block Numbers, T ground	ax Parce	I Number, Le	gal Description, e	tc.)	
A4. Building Use (	e.g., Resider	ntial, Non-Residential,	, Addition	n, Accessory,	etc.) Resident	ial	and and a state of the
A5. Latitude/Longi	tude: Lat. 3	3° 37' 12.4" N	Long. 7	78° 57' 45.4" V	N Horizonta	al Datum: 🔲 NAD	1927 🔀 NAD 1983
A6. Attach at leas	t 2 photograp	hs of the building if th	ne Certific	cate is being	used to obtain floo	od insurance.	
A7. Building Diagr	am Number	6					
A8. For a building	with a crawls	space or enclosure(s)	:				
a) Square for	tage of crawl	Ispace or enclosure(s	.)	/	132.00 sq ft		
b) Number of	permanent flo	ood openings in the c	rawlspac	e or enclosur	re(s) within 1.0 foo	ot above adjacent gr	ade 2
c) Total net ar	ea of flood of	penings in A8.b	V	140.00 sq ii	n		
d) Engineered	d flood openir	ngs? 🗌 Yes 🗵	No V	/			
A9. For a building	with an attach	ned garage;					
a) Square foo				N/A sq f	9		
			the shoel of			Second and N/A	
		ood openings in the a	ttached g			ljacent grade M/A	
c) Total net ar	ea of flood op	penings in A9.b	1100	N/A so	q in		
d) Engineered	l flood openin	ngs? 🗌 Yes 🔀	No	/			
	91	ECTION B - FLOOD	INSUR/		MAD (EIRM) IN	EORMATION	
B1. NFIP Commun		Community Number	INSON	B2. County		PORMATION	B3. State
Horry County		450104		Horry		1-2	South Carolina
B4. Map/Panel Number	B5. Suffix	B6. FIRM Index Date	Eff	RM Panel fective/ evised Date	B8. Flood Zone(s)	B9. Base Flood I (Zone AO, us	Elevation(s) se Base Flood Depth)
45051C0752	H	09-17-2003	08-23-	1999	AE	15	
<u> </u>			V			1	Not the second
		Base Flood Elevation			Contract of the second s	d in Item B9:	19
B11. Indicate elev	ation datum i	used for BFE in Item I	B9: 🗙 N	NGVD 1929	NAVD 1988	Other/Source:	
P12 to the building	a located in a	Capatal Parriar Pag	ouroop C	water (CPD)	E) area as Othenui	an Drotocted Area (	
		a Coastal Barrier Res			5) area or Otherwi	se Protected Area (	OPA)? 🗌 Yes 🔀 No
Designation	Date:		] CBRS	OPA			

# 78742 SR62 6/22/18

## **ELEVATION CERTIFICATE**

OMB No.	1660-0008	
Expiration	Date: November 30, 2018	

IMPORTANT: In these spaces, copy the corresp	onding information from S	Section A.	FORIN	SURANC	E COMPANY US
Building Street Address (including Apt., Unit, Suite 1545 Neptune Road			-	Number:	
City Myrtle Beach		IP Code 9575	Compa	iny NAIC I	Number
SECTION C - BUILD	ING ELEVATION INFORM	ATION (SURVEY F	EQUIRE	D)	The second
*A new Elevation Certificate will be required C2: Elevations – Zones A1–A30, AE, AH, A (wit	when construction of the bui h BFE), VE, V1–V30, V (with	BFE), AR, AR/A, AF	RAE. AR	A1-A30.	hed Construction
Complete Items C2.a-h below according to	the building diagram specifie	d in Item A7. In Pue	rto Rico o	nly, enter	meters.
Benchmark Utilized: SCCC 5200B		m: NGVD 1929			
Indicate elevation datum used for the elevat		elow.			
✓ ☑ NGVD 1929 □ NAVD 1988 □ Datum used for building elevations must be	and the second se	REE			
Butan about for building clovations must be		S DI L.	Che	eck the me	asurement used.
<ul> <li>Top of bottom floor (including basement,</li> </ul>	crawlspace, or enclosure flo	or)	14.5	🔀 feet	meters
(b) Top of the next higher floor		1. <u>1. 1. 1. 1. 1. 1. 1. 1. 1. 1. 1. 1. 1. 1</u>	24.8	🔀 feet	meters
Bottom of the lowest horizontal structural	member (V Zones only)		N/A	🔀 feet	meters
d) Attached garage (top of slab)		and the second s	N/A	X  feet	meters
<ul> <li>Lowest elevation of machinery or equipm (Describe type of equipment and location)</li> </ul>	nent servicing the building		16.0	🔀 feet	meters
Lowest adjacent (finished) grade next to	and a control of a state to be a		12.3	🔀 feet	meters
g) Highest adjacent (finished) grade next to		A STATISTICS	14.2	🔀 feet	meters
			1 1.2		
<ul> <li>47) Lowest adjacent grade at lowest elevation structural support</li> </ul>	in of deck or stairs, including		N/A	🔀 feet	meters
SECTION D - SURV	YEYOR, ENGINEER, OR A	RCHITECT CERTIN	ICATIO	N	
This certification is to be signed and sealed by a I certify that the information on this Certificate rep statement may be punishable by fine or imprison Were latitude and longitude in Section A provider	land surveyor, engineer, or a presents my best efforts to in ment under 18 U.S. Code, S	architect authorized b terpret the data avail ection 1001.	y law to c able. I un	certify elev	that any false
				спеск пег	e if attachments.
Certifier's Name Ira Hardwick	License Number 25085	UTH CAROLANS		UNISOUTH	CAROL
Title Professional Engineer		NELSON L.	analation	San R	lace
Company Name Nelson L. Hardwick & Associates, Inc.		No. 1033	unanti -	N	eal
Address PO Box 15909	(A)	E OF AUTHORITIE			ARDWICH
City Surfside Beach	State South Carolina	ZIP Code 29587			MINING.
Signature	Date 06-21-2018	Telephone (843) 238-1142	Ext.	Land	
Copy all pages of this Elevation Certificate and all a	ttachments for (1) community	official, (2) insurance	agent/con	mpany, an	d (3) building owne
Comments (including type of equipment and loca 1) A8 & C2(a) refers to an unfinished, non-structu 2) C2(e) refers to the water heater located in the	iral storage enclosure.				

OMB No. 1660-0008

#### **ELEVATION CERTIFICATE** Expiration Date: November 30, 2018 IMPORTANT: In these spaces, copy the corresponding information from Section A. FOR INSURANCE COMPANY USE Building Street Address (including Apt., Unit, Suite, and/or Bldg, No.) or P.O. Route and Box No. Policy Number: 1545 Neptune Road Company NAIC Number City State **ZIP** Code Myrtle Beach South Carolina 29575 SECTION E - BUILDING ELEVATION INFORMATION (SURVEY NOT REQUIRED) FOR ZONE AO AND ZONE A (WITHOUT BFE) For Zones AO and A (without BFE), complete Items E1-E5. If the Certificate is intended to support a LOMA or LOMR-F request, complete Sections A, B, and C. For Items E1-E4, use natural grade, if available. Check the measurement used. In Puerto Rico only, enter meters. E1. Provide elevation information for the following and check the appropriate boxes to show whether the elevation is above or below the highest adjacent grade (HAG) and the lowest adjacent grade (LAG). a) Top of bottom floor (including basement, crawlspace, or enclosure) is feet meters above or below the HAG. b) Top of bottom floor (including basement, crawlspace, or enclosure) is above or below the LAG. feet meters E2. For Building Diagrams 6-9 with permanent flood openings provided in Section A Items 8 and/or 9 (see pages 1-2 of Instructions), the next higher floor (elevation C2.b in the diagrams) of the building is feet meters above or below the HAG. E3. Attached garage (top of slab) is feet meters above or below the HAG. E4. Top of platform of machinery and/or equipment servicing the building is feet meters above or below the HAG. E5. Zone AO only. If no flood depth number is available, is the top of the bottom floor elevated in accordance with the community's floodplain management ordinance? Yes No Unknown. The local official must certify this information in Section G. SECTION F - PROPERTY OWNER (OR OWNER'S REPRESENTATIVE) CERTIFICATION The property owner or owner's authorized representative who completes Sections A, B, and E for Zone A (without a FEMA-issued or community-issued BFE) or Zone AO must sign here. The statements in Sections A, B, and E are correct to the best of my knowledge. Property Owner or Owner's Authorized Representative's Name Address City State ZIP Code Date Telephone Signature Comments

Form Page 3 of 6

Check here if attachments.

### **ELEVATION CERTIFICATE**

	78742 SIZ42 GIT		
	SICE	- Lux	
ELEVATION CERTIFICATE	61	2418	OMB No. 1660-0008 Expiration Date: November 30, 2018
IMPORTANT: In these spaces, copy the cor			FOR INSURANCE COMPANY USE
Building Street Address (including Apt., Unit, 3 1545 Neptune Road	Suite, and/or Bldg. No.) or P	P.O. Route and Box No	p. Policy Number:
City Myrtle Beach	State ✓ South Carolina	ZIP Code 29575	Company NAIC Number
SECT	ION G - COMMUNITY INFO	ORMATION (OPTION	AL)
	on Certificate. Complete the enter meters. aken from other documentat	applicable item(s) and ion that has been sign	n management ordinance can complete i sign below. Check the measurement ed and sealed by a licensed surveyor, ate the source and date of the elevation
data in the Comments area below.)	ction E for a building located	in Zone A (without a l	FEMA-issued or community-issued BFE)
G4. Permit Number	G5. Date Permit Issued		G6. Date Certificate of Compliance/Occupancy Issued
<ul> <li>G8. Elevation of as-built lowest floor (including) of the building:</li> <li>G9. BFE or (in Zone AO) depth of flooding a</li> <li>G10. Community's design flood elevation:</li> <li>Local Official's Name</li> </ul>	t the building site:	[]	feet meters Datum feet meters Datum feet meters Datum
		ine	
Community Name	Т	elephone	
Signature	C	Date	
Comments (including type of equipment and le	ocation, per C2(e), if applica	able)	

Check here if attachments.

5262 6/22/18

#### **ELEVATION CERTIFICATE**

### **BUILDING PHOTOGRAPHS**

See Instructions for Item A6.

OMB No. 1660-0008 Expiration Date: November 30, 2018

IMPORTANT: In t	hese spaces, copy th	FOR INSURANCE COMPANY USE		
Building Street Ac 1545 Neptune Ro		Unit, Suite, and/or Bldg. No.) or P.C	D. Route and Box No.	Policy Number:
City Myrtle Beach	1	State South Carolina	ZIP Code 29575	Company NAIC Number

If using the Elevation Certificate to obtain NFIP flood insurance, affix at least 2 building photographs below according to the instructions for Item A6. Identify all photographs with date taken; "Front View" and "Rear View"; and, if required, "Right Side View" and "Left Side View." When applicable, photographs must show the foundation with representative examples of the flood openings or vents, as indicated in Section A8. If submitting more photographs than will fit on this page, use the Continuation Page.





Photo One Caption Front View 6/21/2018

Clear Photo One



# 78742 50262 612218

#### **ELEVATION CERTIFICATE**

#### **BUILDING PHOTOGRAPHS**

Continuation Page

OMB No. 1660-0008 Expiration Date: November 30, 2018

MPORTANT: In these spaces, copy	FOR INSURANCE COMPANY USE		
Building Street Address (including Apt 1545 Neptune Road	, Unit, Suite, and/or Bldg. No.) or F	.O. Route and Box No.	Policy Number:
City Myrtle Beach	State South Carolina	ZIP Code 29575	Company NAIC Number

If submitting more photographs than will fit on the preceding page, affix the additional photographs below. Identify all photographs with: date taken; "Front View" and "Rear View"; and, if required, "Right Side View" and "Left Side View." When applicable, photographs must show the foundation with representative examples of the flood openings or vents, as indicated in Section A8.



Photo Three Caption Right Side View 6/21/2018

omee

**Clear Photo Three** 




Photo Four Caption Left Side View 6/21/2018

Clear Photo Four