78912

U.S. DEPARTMENT OF HOMELAND SECURITY Federal Emergency Management Agency National Flood Insurance Program

OMB No. 1660-0008 Expiration Date: November 30, 2018

Ret - 18-18

ELEVATION CERTIFICATE

Important: Follow the instructions on pages 1-9.

SECTION A - PROPERTY INFORMATION					FOR INSURANCE COMPANY
A1. Building Owner's Name Perry & Shelley Richardson					Policy Number:
A2. Building Stre Box No. 683 Bucks Trail	et Address (ind	cluding Apt., Unit, Sui	te, and/or Bldg. No.)	or P.O. Route and	Company NAIC Number:
City	/		State		ZIP Code
Longs			South C	arolina	29568
a manage in the	and the second		ax Parcel Number, Le Golf Plantation) Tax		2.) PIN# 266-12-01-0002
A4. Building Use	(e.g., Resider	tial, Non-Residential,	Addition, Accessory,	etc.) Residentia	al de la constante de la const
A5. Latitude/Lon	gitude: Lat. 3	3.9265	Long78.7200	Horizontal	Datum: NAD 1927 X NAD 198
A6. Attach at lea	st 2 photograp	hs of the building if th	e Certificate is being	used to obtain floor	insurance
A7. Building Diag	a no cate da		lo o o i unosto to pointg		
		pace or enclosure(s):			
a) Square fo	ootage of crawl	space or enclosure(s)	N/A sq ft	1
b) Number o	f permanent flo	ood openings in the ci	rawlspace or enclosu	re(s) within 1.0 foot	above adjacent grade N/A
c) Total net	area of flood of	penings in A8.b	N/A sq i	n	
d) Engineer	ed flood openir	ngs? Yes X	No		
a) mighteen	a need aport				
49. For a building					
		ned garage:	680.00 sq	ft	
a) Square fo	with an attach otage of attach	ned garage: ned garage	680.00 sq		acent grade N/A
b) Number o	y with an attach otage of attach f permanent flo	ned garage: ned garage pod openings in the a	680.00 sq ttached garage within	1.0 foot above adj	acent grade N/A
a) Square fo b) Number o	y with an attach otage of attach f permanent flo	ned garage: ned garage	680.00 sq	1.0 foot above adj	acent grade N/A
a) Square forb) Number ofc) Total net in	y with an attach otage of attach f permanent flo	ned garage: ned garage bod openings in the a benings in A9.b	680.00 sq ttached garage within N/A s	1.0 foot above adj	acent grade N/A
a) Square forb) Number ofc) Total net in	y with an attach otage of attach f permanent flo area of flood op	ned garage: ned garage bod openings in the a benings in A9.b	680.00 sq ttached garage within N/A s	1.0 foot above adj	acent grade N/A
a) Square forb) Number ofc) Total net in	y with an attach otage of attach f permanent flo area of flood op ad flood openin	ned garage: ned garage bod openings in the a penings in A9.b ngs? Yes 🔀	680.00 sq ttached garage within N/A s	1.0 foot above adji q in	
 a) Square for b) Number of c) Total net of d) Engineered 	y with an attach otage of attach f permanent fio area of flood op ed flood openin SE unity Name & C	ned garage: ned garage bod openings in the a penings in A9.b ngs? Yes 🔀	680.00 sq ttached garage within N/A s No	1.0 foot above adji q in MAP (FIRM) INF	ORMATION B3. State
 a) Square for b) Number of c) Total net of d) Engineered 	y with an attach otage of attach f permanent fio area of flood op ed flood openin SE unity Name & C	ned garage: ned garage bod openings in the a benings in A9.b lgs? Yes ECTION B – FLOOD	680.00 sq ttached garage within N/A s No	1.0 foot above adji q in MAP (FIRM) INF	ORMATION
 a) Square for b) Number of c) Total net of d) Engineered 	y with an attach otage of attach f permanent fio area of flood op ed flood openin SE unity Name & C	ned garage: ned garage bod openings in the a benings in A9.b lgs? Yes ECTION B – FLOOD	680.00 sq ttached garage within N/A s No INSURANCE RATE B2. County Horry B7. FIRM Panel Effective/	1.0 foot above adji q in MAP (FIRM) INF	ORMATION B3. State
 a) Square for b) Number of c) Total net if d) Engineeree 31. NFIP Communication of the second secon	y with an attack otage of attack f permanent flo area of flood op ed flood openin SE unity Name & C 0104	hed garage: hed garage bod openings in the a benings in A9.b ngs? Yes ECTION B - FLOOD Community Number B6. FIRM Index	680.00 sq ttached garage within N/A s No INSURANCE RATE B2. County Horry B7. FIRM Panel	1.0 foot above adja q in MAP (FIRM) INF Name B8. Flood	ORMATION B3. State South Carolina B9. Base Flood Elevation(s)
 a) Square for b) Number of c) Total net if d) Engineeree 31. NFIP Communication of the second secon	y with an attach otage of attach f permanent flo area of flood op ed flood openin SE unity Name & C 0104 B5. Suffix	hed garage: hed garage bod openings in the a benings in A9.b gs? Yes ECTION B – FLOOD Community Number B6. FIRM Index Date	680.00 sq ttached garage within N/A s No INSURANCE RATE B2. County Horry B7. FIRM Panel Effective/ Revised Date	1.0 foot above adja q in MAP (FIRM) INF Name B8. Flood Zone(s)	ORMATION B3. State South Carolina B9. Base Flood Elevation(s) (Zone AO, use Base Flood Depth
 a) Square for b) Number of c) Total net if d) Engineeree 31. NFIP Communication 32. NFIP Communication 33. NFIP Communication 33. NFIP Communication 33. NFIP Communication 34. NFIP Communicat	y with an attach otage of attach f permanent flo area of flood op ed flood openin SE unity Name & C 0104 B5. Suffix J	hed garage: hed garage bod openings in the a benings in A9.b gs? ☐ Yes ⊠ CTION B – FLOOD Community Number B6. FIRM Index Date 09-17-2003	680.00 sq ttached garage within N/A s No INSURANCE RATE B2. County Horry B7. FIRM Panel Effective/ Revised Date 08-23-1999	1.0 foot above adju q in MAP (FIRM) INF Name B8. Flood Zone(s) X, AE	ORMATION B3. State South Carolina B9. Base Flood Elevation(s) (Zone AO, use Base Flood Depth 20
 a) Square for b) Number of c) Total net if d) Engineered 31. NFIP Communication 4. Map/Panel Number 5051 C0 415 310. Indicate the 	y with an attach otage of attach f permanent flo area of flood op ed flood openin SE unity Name & C 0104 B5. Suffix J e source of the	hed garage: hed garage bod openings in the a benings in A9.b gs? ☐ Yes ⊠ CCTION B – FLOOD Community Number B6. FIRM Index Date 09-17-2003 Base Flood Elevation	680.00 sq ttached garage within N/A s No INSURANCE RATE B2. County Horry B7. FIRM Panel Effective/ Revised Date 08-23-1999	1.0 foot above adju q in MAP (FIRM) INF Name B8. Flood Zone(s) X, AE flood depth entered	ORMATION B3. State South Carolina B9. Base Flood Elevation(s) (Zone AO, use Base Flood Depth 20
 a) Square for b) Number of c) Total net if d) Engineers 31. NFIP Communication of the second	y with an attach otage of attach f permanent flo area of flood op ed flood openin SE unity Name & C 0104 B5. Suffix J e source of the file [] FIRM	hed garage: hed garage bod openings in the a benings in A9.b gs? ☐ Yes ⊠ ECTION B – FLOOD Community Number B6. FIRM Index Date 09-17-2003 Base Flood Elevatior ☐ Community Dete	680.00 sq ttached garage within N/A s No INSURANCE RATE B2. County Horry B7. FIRM Panel Effective/ Revised Date 08-23-1999	1.0 foot above adju q in MAP (FIRM) INF Name B8. Flood Zone(s) X, AE Rood depth entered urce: Lomar Cased	ORMATION B3. State South Carolina B9. Base Flood Elevation(s) (Zone AO, use Base Flood Depth 20 in Item B9:
 a) Square for b) Number of c) Total net if d) Engineeree 31. NFIP Communication of the second secon	y with an attach otage of attach of permanent flo area of flood op ed flood openin SE unity Name & C 0104 B5. Suffix J e source of the file FIRM evation datum of	hed garage: hed garage bod openings in the a benings in A9.b gs? □ Yes ⊠ CCTION B – FLOOD Community Number B6. FIRM Index Date 09-17-2003 Base Flood Elevatior □ Community Dete used for BFE in Item I	680.00 sq ttached garage within N/A s No INSURANCE RATE B2. County Horry B7. FIRM Panel Effective/ Revised Date 08-23-1999 n (BFE) data or base f rmined 🖾 Other/So	A 1.0 foot above adju q in MAP (FIRM) INF Name B8. Flood Zone(s) X, AE Flood depth entered urce: Lomar Cases NAVD 1988	ORMATION B3. State South Carolina B9. Base Flood Elevation(s) (Zone AO, use Base Flood Depth 20 in Item B9: # 06-04-B138X Dated 03/30/2006 Other/Source:
a) Square for b) Number of c) Total net is d) Engineere B1. NFIP Communi- Horry County 45 4. Map/Panel Number 5051 C0 415 B10. Indicate the D FIS Pro- B11. Indicate ele	y with an attach otage of attach f permanent fid area of flood op ed flood openin SE unity Name & C 0104 B5. Suffix J e source of the file [] FIRM evation datum u ing located in a	hed garage: hed garage bod openings in the a benings in A9.b gs? □ Yes ⊠ CCTION B – FLOOD Community Number B6. FIRM Index Date 09-17-2003 Base Flood Elevatior □ Community Dete used for BFE in Item I	680.00 sq ttached garage within N/A s No INSURANCE RATE B2. County Horry B7. FIRM Panel Effective/ Revised Date 08-23-1999 n (BFE) data or base f rmined 🖾 Other/So	A 1.0 foot above adju q in MAP (FIRM) INF Name B8. Flood Zone(s) X, AE Flood depth entered urce: Lomar Cases NAVD 1988	ORMATION B3. State South Carolina B9. Base Flood Elevation(s) (Zone AO, use Base Flood Depth 20 in Item B9: # 06-04-B138X Dated 03/30/2006

IMPORTANT: In these spaces, copy the corresponding information from Section A. Building Street Address (including Apt., Unit, Suite, and/or Bldg. No.) or P.O. Route and Box No. 683 Bucks Trail City City State ZIP Code Longs South Carolina SECTION C – BUILDING ELEVATION INFORMATION (SURVEY F C1. Building elevations are based on: Construction Drawings* Building Under Construction Building Under Construction *A new Elevation Certificate will be required when construction of the building is complete. C2. Elevations – Zones A1–A30, AE, AH, A (with BFE), VE, V1–V30, V (with BFE), AR, AR/A, AF Complete Items C2.a–h below according to the building diagram specified in Item A7. In Puer	ruction* Finished Construction
683 Bucks Trail City State ZIP Code Longs South Carolina 29568 SECTION C – BUILDING ELEVATION INFORMATION (SURVEY F C1. Building elevations are based on: Construction Drawings* Building Under Construction Travings* *A new Elevation Certificate will be required when construction of the building is complete. C2. Elevations – Zones A1–A30, AE, AH, A (with BFE), VE, V1–V30, V (with BFE), AR, AR/A, AF	Company NAIC Number REQUIRED) ruction* I Finished Construction R/AE, AR/A1-A30, AR/AH, AR/AO.
Longs South Carolina 29568 SECTION C – BUILDING ELEVATION INFORMATION (SURVEY F C1. Building elevations are based on: Construction Drawings* Building Under Construction Travings* *A new Elevation Certificate will be required when construction of the building is complete. C2. Elevations – Zones A1–A30, AE, AH, A (with BFE), VE, V1–V30, V (with BFE), AR, AR/A, AF	REQUIRED)
C1. Building elevations are based on: Construction Drawings* Building Under Construction *A new Elevation Certificate will be required when construction of the building is complete. C2. Elevations – Zones A1–A30, AE, AH, A (with BFE), VE, V1–V30, V (with BFE), AR, AR/A, AF	ruction* Finished Construction
*A new Elevation Certificate will be required when construction of the building is complete. C2_Elevations – Zones A1–A30, AE, AH, A (with BFE), VE, V1–V30, V (with BFE), AR, AR/A, AF	R/AE, AR/A1-A30, AR/AH, AR/AO.
Benchmark Utilized: <u>26.03'</u> Indicate elevation datum used for the elevations in items a) through h) below.	
NGVD 1929 NAVD 1988 Other/Source:	
Datum used for building elevations must be the same as that used for the BFE.	Check the measurement used.
a) Top of bottom floor (including basement, crawlspace, or enclosure floor)	25.50 X feet meters
b) Top of the next higher floor	N/A feet meters
C Bottom of the lowest horizontal structural member (V Zones only)	N/A feet meters
Attached garage (top of slab)	24.90 X feet meters
(Describe type of equipment and location in Comments)	24.90 X feet meters
-f) Lowest adjacent (finished) grade next to building (LAG)	24.50 X feet meters
	24.70 X feet meters
 b) Lowest adjacent grade at lowest elevation of deck or stairs, including structural support 	24.60 X feet meters
SECTION D - SURVEYOR, ENGINEER, OR ARCHITECT CERTIF	FICATION
This certification is to be signed and sealed by a land surveyor, engineer, or architect authorized b I certify that the information on this Certificate represents my best efforts to interpret the data avail statement may be punishable by fine or imprisonment under 18 U.S. Code, Section 1001.	y law to certify elevation information. able. I understand that any false
Were latitude and longitude in Section A provided by a licensed land surveyor? Xes No	Check here if attachments.
Certifier's Name License Number Harry F. Bruton, III 24275	STATISTICS OF STATISTICS
	- CARO
Title Professional Land Surveyor	No. 24275
Company Name Harry F. Bruton & Associates	No. 24275
Address 905-2 Sea Mountain Highway	THE SURVEYOR OT
CityStateZIP CodeNorth Myrtle BeachSouth Carolina29582	No. 24275 HTTP: F. BRUILING
Signature Date Telephone 06-11-2018 (843) 281-8822	Ext.
Copy all pages of this Elevation Certificate and all attachments for (1) community official, (2) insurance	agent/company, and (3) building owner
Comments (including type of equipment and location, per C2(e), if applicable) This is a final-construction elevation certificate. Home is a one story frame with attached garage grade concrete foundation located in an "X" & AE 20 flood zone. Finish floor at 25.50'. Attached g of 24.90'. Lowest mechanicals servicing the building is the HVAC unit located at right rear of home	arage totals 680 sq.ft. at an elevation

1....

.t .

î

ŝ

ELEVATION CERTIFICATE	and the second		Expiration	Date: November 30, 201
PORTANT: In these spaces, copy the cor	FOR INS	FOR INSURANCE COMPANY US		
Building Street Address (including Apt., Unit, S 83 Bucks Trail	Suite, and/or Bldg. No.) or P.	0. Route and Box N	o. Policy Nu	mber:
City	State	ZIP Code	Company	NAIC Number
ongs	South Carolina	29568		
	DING ELEVATION INFORM OR ZONE AO AND ZONE			D)
or Zones AO and A (without BFE), complete complete Sections A, B,and C. For Items E1–I enter meters.				
 Provide elevation information for the follow the highest adjacent grade (HAG) and the a) Top of bottom floor (including baseme 	e lowest adjacent grade (LAC		hether the eleva	ion is above or below
crawlspace, or enclosure) is	a la companya de la c	feet 🗌	meters 🗌 abo	ve or 🗌 below the HAG
b) Top of bottom floor (including baseme crawlspace, or enclosure) is	nt,	feet 🗌	meters abo	ve or 🗌 below the LAG.
2. For Building Diagrams 6–9 with permaner	at flood openings provided in			
the next higher floor (elevation C2.b in the diagrams) of the building is	a weet open ange preserve			ve or Delow the HAG.
			_	
3. Attached garage (top of slab) is			meters 🔄 abo	ve or below the HAG.
 Top of platform of machinery and/or equip servicing the building is 	ement	feet	meters 🗌 abo	ve or 🗌 below the HAG
5. Zone AO only: If no flood depth number is floodplain management ordinance?				nformation in Section G.
	TY OWNER (OR OWNER'S			
SECTION F – PROPER The property owner or owner's authorized repr community-issued BFE) or Zone AO must sign Property Owner or Owner's Authorized Repres	esentative who completes S here. The statements in Se	ections A, B, and E	for Zone A (with	out a FEMA-issued or
he property owner or owner's authorized repr ommunity-issued BFE) or Zone AO must sign	esentative who completes S here. The statements in Se	ections A, B, and E t ctions A, B, and E ar	for Zone A (with	out a FEMA-issued or
he property owner or owner's authorized repr ommunity-issued BFE) or Zone AO must sign roperty Owner or Owner's Authorized Repres ddress	esentative who completes S here. The statements in Sec sentative's Name	ections A, B, and E t ctions A, B, and E ar	for Zone A (witho e correct to the	out a FEMA-issued or best of my knowledge.
he property owner or owner's authorized repr ommunity-issued BFE) or Zone AO must sign roperty Owner or Owner's Authorized Repres ddress	esentative who completes S here. The statements in Se sentative's Name City	ections A, B, and E t ctions A, B, and E ar	for Zone A (without correct to the logo of	out a FEMA-issued or best of my knowledge.
he property owner or owner's authorized repr ommunity-issued BFE) or Zone AO must sign roperty Owner or Owner's Authorized Repres ddress	esentative who completes S here. The statements in Se sentative's Name City	ections A, B, and E t ctions A, B, and E ar	for Zone A (without correct to the logo of	out a FEMA-issued or best of my knowledge.
he property owner or owner's authorized repr ommunity-issued BFE) or Zone AO must sign roperty Owner or Owner's Authorized Repres ddress	esentative who completes S here. The statements in Se sentative's Name City	ections A, B, and E t ctions A, B, and E ar	for Zone A (without correct to the logo of	out a FEMA-issued or best of my knowledge.
he property owner or owner's authorized repr ommunity-issued BFE) or Zone AO must sign roperty Owner or Owner's Authorized Repres ddress ignature	esentative who completes S here. The statements in Se sentative's Name City	ections A, B, and E t ctions A, B, and E ar	for Zone A (without correct to the logo of	out a FEMA-issued or best of my knowledge.
he property owner or owner's authorized repr ommunity-issued BFE) or Zone AO must sign roperty Owner or Owner's Authorized Repres ddress ignature	esentative who completes S here. The statements in Se sentative's Name City	ections A, B, and E t ctions A, B, and E ar	for Zone A (without correct to the logo of	out a FEMA-issued or best of my knowledge.
he property owner or owner's authorized repr ommunity-issued BFE) or Zone AO must sign roperty Owner or Owner's Authorized Repres ddress ignature	esentative who completes S here. The statements in Se sentative's Name City	ections A, B, and E t ctions A, B, and E ar	for Zone A (without correct to the logo of	out a FEMA-issued or best of my knowledge.
he property owner or owner's authorized repr ommunity-issued BFE) or Zone AO must sign roperty Owner or Owner's Authorized Repres ddress ignature	esentative who completes S here. The statements in Se sentative's Name City	ections A, B, and E t ctions A, B, and E ar	for Zone A (without correct to the logo of	out a FEMA-issued or best of my knowledge.
he property owner or owner's authorized repr ommunity-issued BFE) or Zone AO must sign roperty Owner or Owner's Authorized Repres ddress ignature	esentative who completes S here. The statements in Se sentative's Name City	ections A, B, and E t ctions A, B, and E ar	for Zone A (without correct to the logo of	out a FEMA-issued or best of my knowledge.
he property owner or owner's authorized repr ommunity-issued BFE) or Zone AO must sign roperty Owner or Owner's Authorized Repres ddress	esentative who completes S here. The statements in Se sentative's Name City	ections A, B, and E t ctions A, B, and E ar	for Zone A (without correct to the logo of	out a FEMA-issued or best of my knowledge.
he property owner or owner's authorized repr ommunity-issued BFE) or Zone AO must sign roperty Owner or Owner's Authorized Repres ddress	esentative who completes S here. The statements in Se sentative's Name City	ections A, B, and E t ctions A, B, and E ar	for Zone A (without correct to the logo of	out a FEMA-issued or best of my knowledge.
The property owner or owner's authorized repromunity-issued BFE) or Zone AO must sign Property Owner or Owner's Authorized Repres	esentative who completes S here. The statements in Se sentative's Name City	ections A, B, and E t ctions A, B, and E ar	for Zone A (without correct to the logo of	out a FEMA-issued or best of my knowledge.
The property owner or owner's authorized repr ommunity-issued BFE) or Zone AO must sign Property Owner or Owner's Authorized Repres address	esentative who completes S here. The statements in Se sentative's Name City	ections A, B, and E t ctions A, B, and E ar	for Zone A (without correct to the logo of	out a FEMA-issued or best of my knowledge.
he property owner or owner's authorized repr ommunity-issued BFE) or Zone AO must sign roperty Owner or Owner's Authorized Repres ddress	esentative who completes S here. The statements in Se sentative's Name City	ections A, B, and E t ctions A, B, and E ar	for Zone A (without correct to the logo of	out a FEMA-issued or best of my knowledge.
he property owner or owner's authorized repr ommunity-issued BFE) or Zone AO must sign roperty Owner or Owner's Authorized Repres ddress	esentative who completes S here. The statements in Se sentative's Name City	ections A, B, and E t ctions A, B, and E ar	for Zone A (without correct to the logo of	out a FEMA-issued or best of my knowledge.
he property owner or owner's authorized repr ommunity-issued BFE) or Zone AO must sign roperty Owner or Owner's Authorized Repres ddress	esentative who completes S here. The statements in Se sentative's Name City	ections A, B, and E t ctions A, B, and E ar	for Zone A (without correct to the logo of	out a FEMA-issued or best of my knowledge.
The property owner or owner's authorized repr ommunity-issued BFE) or Zone AO must sign Property Owner or Owner's Authorized Repres address	esentative who completes S here. The statements in Se sentative's Name City	ections A, B, and E t ctions A, B, and E ar	for Zone A (without correct to the left of	out a FEMA-issued or best of my knowledge.

r

ź

2

÷.,

4

ELE	VA	TIOI	V CE	RTI	FIC/	ATE
-----	----	------	------	-----	------	-----

OMB No. 1660-0008 Expiration Date: November 30, 2018

IMPORTANT: In these spaces, copy the corr	FOR INSURANCE COMPANY USE		
Building Street Address (including Apt., Unit, S 683 Bucks Trail	Policy Number:		
City Longs	State South Carolina	ZIP Code 29568	Company NAIC Number
SECTIO	ON G - COMMUNITY INFO	RMATION (OPTIONA	AL)
 engineer, or architect who is authoriz data in the Comments area below.) G2. A community official completed Section Zone AO. 	Certificate. Complete the a ter meters. en from other documentation ed by law to certify elevation ion E for a building located	applicable item(s) and on that has been signe on information. (Indicat in Zone A (without a F	sign below. Check the measurement ed and sealed by a licensed surveyor, te the source and date of the elevation EMA-issued or community-issued BFE)
G3. The following information (Items G4-		anity hoodplain manag	jement purposes.
G4. Permit Number	G5. Date Permit Issued	G	 Date Certificate of Compliance/Occupancy Issued
 G7. This permit has been issued for: G8. Elevation of as-built lowest floor (including of the building: G9. BFE or (in Zone AO) depth of flooding at 1 G10. Community's design flood elevation: 			feet meters Datum feet meters Datum feet meters Datum
Local Official's Name		tle	
Community Name	Te	elephone	
Signature	Da	ate	
Comments (including type of equipment and loc	ation, per C2(e), if applicat	ole)	
12			Check here if attachments.

...

ELEVATION CERTIFICATE

BUILDING PHOTOGRAPHS

See Instructions for Item A6.

OMB No. 1660-0008 Expiration Date: November 30, 2018

IMPORTANT: In these spaces, copy	the corresponding information from	om Section A.	FOR INSURANCE COMPANY USE
Building Street Address (including Ap 683 Bucks Trail	t., Unit, Suite, and/or Bldg. No.) or P.	.O. Route and Box No.	Policy Number:
City Longs	State South Carolina	ZIP Code 29568	Company NAIC Number

If using the Elevation Certificate to obtain NFIP flood insurance, affix at least 2 building photographs below according to the instructions for Item A6. Identify all photographs with date taken; "Front View" and "Rear View"; and, if required, "Right Side View" and "Left Side View." When applicable, photographs must show the foundation with representative examples of the flood openings or vents, as indicated in Section A8. If submitting more photographs than will fit on this page, use the Continuation Page.




Photo One Caption

Front 06/11/2018

Clear Photo One




Photo Two Caption Right 06/11/2018

FEMA Form 086-0-33 (7/15)

Clear Photo Two

ELEVATION CERTIFICATE


BUILDING PHOTOGRAPHS

Continuation Page

OMB No. 1660-0008 Expiration Date: November 30, 2018

IMPORTANT: In these spaces, o	opy the corresponding information fro	om Section A.	FOR INSURANCE COMPANY USE
Building Street Address (including 683 Bucks Trail	Apt., Unit, Suite, and/or Bldg. No.) or P.	O. Route and Box No.	Policy Number:
City Longs	State South Carolina	ZIP Code 29568	Company NAIC Number

If submitting more photographs than will fit on the preceding page, affix the additional photographs below. Identify all photographs with: date taken; "Front View" and "Rear View"; and, if required, "Right Side View" and "Left Side View." When applicable, photographs must show the foundation with representative examples of the flood openings or vents, as indicated in Section A8.






Photo Four Caption

FEMA Form 086-0-33 (7/15)

Clear Photo Four