U.S. DEPARTMENT OF HOMELAND SECURITY

Federal Emergency Management Agency National Flood Insurance Program



0MB No. 1660-0008 BU3 2 Expiration Date: November 30, 2022

ELEVATION CERTIFICATE

Important: Follow the instructions on pages 1-9.

Copy all pages of this Elevation Certificate and all attachments for (1) community official, (2) insurance agent/company, and (3) building owner.

	SEC	TION A - PROPERTY	INFOR	MATION	Coulding the Second	FOR INSUR	RANCE COMPANY USE
A1. Building Owr Mario & Maria Ca						Policy Num	ber:
A2. Building Stre Box No. 6001 South Kings		cluding Apt., Unit, Suit	te, and/or	r Bldg. No.) c	or P.O. Route and	Company N	NAIC Number:
City Myrtle Beach	/			State South C	arolina /	ZIP Code 29576	
A3. Property Des TMS #192-81-15		nd Block Numbers, Ta 913040089	ax Parcel	Number, Le	gal Description, etc	2.)	
A4. Building Use	(e.g., Resider	ntial, Non-Residential,	Addition	, Accessory,	etc.) Residentia		
A5. Latitude/Long	gitude: Lat. 3	3° 37' 04.5" N	Long. 78	8° 57' 40.0" V	V Horizontal	Datum: NAD	1927 × NAD 1983
A6. Attach at lea	st 2 photograp	hs of the building if th	e Certific	ate is being i	used to obtain flood	d insurance.	
A7. Building Diag	ram Number	6					
A8. For a building	with a crawls	space or enclosure(s):					
a) Square fo	otage of craw	space or enclosure(s)			150.00 sq ft		
b) Number o	f permanent flo	ood openings in the cr	awlspace	e or enclosur	e(s) within 1.0 foot	above adjacent gra	ade 2
c) Total net	area of flood o	penings in A8.b	-	210.00 sq ii	1		
d) Engineere	ed flood openir	ngs? Yes 🖂 I	Vo				
A9. For a building	with an attack	and darage.					
				N/A sq f			
	otage of attach					- N/A	
		ood openings in the a	tached g			acent grade N/A	
c) Total net a	area of flood o	penings in A9.b	•	N/A so	in		
d) Engineere	d flood openir	ngs? Yes 🖂	No				
	SI	ECTION B - FLOOD	INSURA	NCE RATE	MAP (FIRM) INF	ORMATION	
		Community Number		B2. County			B3. State
Horry County		450104		Horry			South Carolina
B4. Map/Panel Number	B5. Suffix	B6. FIRM Index Date	Eff	RM Panel ective/ vised Date	B8. Flood Zone(s)	B9. Base Flood E (Zone AO, us	Elevation(s) se Base Flood Depth)
45051C0752	H	09-17-2003	08-23-	1999	AE	16	
		Base Flood Elevation Community Dete				in Item B9:	
B/1. Indicate ele	vation datum	used for BFE in Item I	39: × N	IGVD 1929	☐ NAVD 1988	Other/Source:	
B12. Is the build	ing located in	a Coastal Barrier Res	ources S	ystem (CBRS	S) area or Otherwis	se Protected Area (OPA)? ☐ Yes ⊠ No
Designation	n Date:		CBRS	□ ОРА			

104722 6/4/20 BU32 ELEVATION CERTIFICATE

OMB No. 1660-0008 Expiration Date: November 30, 2022

IMPORTANT: In these spaces, copy the corre	FOR INSURANCE COMPANY USE					
Building Street Address (including Apt., Unit, St. 6001 South Kings Highway Site #1202	te and Box No.	Policy Number:				
City Myrtle Beach	Code 76	Company NAIC Number				
SECTION C - BUIL	LDING ELEVATION INFORMAT	ION (SURVEY RE	QUIR	ED)		
*A new Elevation Certificate will be requir	red when construction of the building				hed Construction	
C2. Elevations – Zones A1–A30, AE, AH, A (Complete Items C2.a–h below according Benchmark Utilized: SCCC 5200B		n Item A7. In Puerto				eg
Indicate elevation datum used for the elevation 1929 NAVD 1988	Other/Source:					
Datum used for building elevations must be	be the same as that used for the B	FE.	Ch	eck the me	easurement use	ed.
 Top of bottom floor (including baseme 	ent, crawlspace, or enclosure floor)		11.3	× feet	meters	2
b) Top of the next higher floor			21.4	× feet	meters	p ³
C) Bottom of the lowest horizontal structu	ural member (V Zones only)		N/A	× feet	meters	,d
d) Attached garage (top of slab)			N/A	× feet	meters	w
Lowest elevation of machinery or equi (Describe type of equipment and locat	ipment servicing the building tion in Comments)		21.4	× feet	meters	
1) Lowest adjacent (finished) grade next	to building (LAG)		9.4	× feet	meters	
g) Highest adjacent (finished) grade next	t to building (HAG)		10.2	× feet	meters	
h) Lowest adjacent grade at lowest eleva structural support	ation of deck or stairs, including		N/A		☐ meters	
SECTION D - SU	RVEYOR, ENGINEER, OR ARC	HITECT CERTIFIC	CATIO	N		
This certification is to be signed and sealed by I certify that the information on this Certificate statement may be punishable by fine or impris	represents my best efforts to inter-	pret the data availal	law to ble. I ur	certify elev	ration information That any false	on.
Were latitude and longitude in Section A provi	ded by a licensed land surveyor?	☐ Yes ⊠ No	\times	Check her	e if attachment	S.
Certifier's Name Ira Hardwick	License Number 25085	MITH CARO		HILLIAN THE	ESSIGNA AND	
Title Professional Engineer	- Indiana	NELSON L.	THE PARTY OF THE P		aire in	THE STATE OF
Company Name Nelson L. Hardwick & Associates, Inc.	CER	HARDWICK & ASSOCIATES No. 1033	NO.	JE STATE OF THE PARTY OF THE PA	eal	thu _{th}
Address PO Box 15909		97	Ville Ville	inna i	GLO CHA	
City Surfside Beach	State South Carolina	ZIP Code 29587				
Signature	Date 06-02-2020	Telephone (843) 238-1142	Ext.	×		
Copy all pages of this Elevation Certificate and a	all attachments for (1) community of	ficial, (2) insurance a	gent/co	mpany, an	d (3) building ov	wner.
Comments (including type of equipment and lot 1) A8 & C2(a) refer to a non-structural, unfinish 2) C2(e) refers to the A/C unit.						

104722

ELEVATION CERTIFICATE

OMB No. 1660-0008 ISLI 3 2 Expiration Date: November 30, 2022

MPORTANT: In the	se spaces, copy the corre	sponding information f	rom Section A.	FOR INSUR	ANCE COMPANY USE
Building Street Addre 6001 South Kings Hi	ess (including Apt., Unit, Sughway Site #1202	ite, and/or Bldg. No.) or F	P.O. Route and Box No	o. Policy Numb	er:
City Myrtle Beach		State South Carolina	ZIP Code 29576	Company NA	AIC Number
		NG ELEVATION INFOR R ZONE AO AND ZONE		NOT REQUIRED)	
complete Sections A enter meters. E1. Provide elevation the highest adjaction and the highest adjaction crawlspace, b) Top of botton crawlspace, b) Top of platform the diagrams) of E3. Attached garage E4. Top of platform servicing the but between the complete servicing the but but between the complete service servi	(without BFE), complete Ite, B, and C. For Items E1–E4 on information for the following cent grade (HAG) and the Imm floor (including basement or enclosure) is m floor (including basement or enclosure) is mgrams 6–9 with permanent floor (elevation C2.b in f the building is e (top of slab) is of machinery and/or equipmilding is	ems E1–E5. If the Certificate, use natural grade, if avoing and check the approprowest adjacent grade (L/L), the flood openings provided from the fes No Unknown the first No Unk	cate is intended to suppailable. Check the mean riste boxes to show what AG). I feet fee	meters above	Puerto Rico only, in is above or below or below the HAG. or below the LAG. 1–2 of Instructions), or below the HAG. or below the G. or below the HAG.
community-issued B	or owner's authorized repre FE) or Zone AO must sign Owner's Authorized Represe	here. The statements in S	Sections A, B, and E Sections A, B, and E a	for Zone A (without re correct to the be	a FEMA-issued or st of my knowledge.
Address		C	City	State	ZIP Code
Signature		С	Date	Telephone	
Comments					
				Che	ck here if attachments.

104722 6/4/20 BW 32 ELEVATION CERTIFICATE

OMB No. 1660-0008 Expiration Date: November 30, 2022

IMPORTANT: In these spaces, copy the c	FOR INSURANCE COMPANY USE		
Building Street Address (including Apt., Uni 6001 South Kings Highway Site #1202	Box No. Policy Number:		
City Myrtle Beach	Company NAIC Number		
SEC	CTION G - COMMUNITY INFORMATION (O	PTIONAL)	
The local official who is authorized by law of Sections A, B, C (or E), and G of this Eleva used in Items G8–G10. In Puerto Rico only	ation Certificate. Complete the applicable item	oodplain management ordinance can complete (s) and sign below. Check the measurement	
G1. The information in Section C was engineer, or architect who is auth data in the Comments area below	orized by law to certify elevation information.	en signed and sealed by a licensed surveyor, (Indicate the source and date of the elevation	
G2. A community official completed S or Zone AO.	Section E for a building located in Zone A (wit	hout a FEMA-issued or community-issued BFE)	
G3. The following information (Items	G4–G10) is provided for community floodplain	n management purposes.	
G4. Permit Number	G5. Date Permit Issued	G6. Date Certificate of Compliance/Occupancy Issued	
G7. This permit has been issued for:	☐ New Construction ☐ Substantial Impro	evement	
G8. Elevation of as-built lowest floor (inclu of the building:	ding basement)	☐ feet ☐ meters Datum	
G9. BFE or (in Zone AO) depth of flooding	at the building site:	☐ feet ☐ meters Datum	
G10. Community's design flood elevation:		☐ feet ☐ meters Datum	
Local Official's Name	Title		
Community Name	Telephone		
Signature	Date		
Comments (including type of equipment and	d location, per C2(e), if applicable)		
		Check here if attachments.	

BUILDING PHOTOGRAPHS

OMB No. 1660-0008

Expiration Date: November 30, 2022

ELEVATION CERTIFICATE

See Instructions for Item A6.

IMPORTANT: In these sp	FOR INSURANCE COMPANY USE			
Building Street Address (in 6001 South Kings Highwa	Policy Number:			
City Myrtle Beach		State South Carolina	ZIP Code 29576	Company NAIC Number

If using the Elevation Certificate to obtain NFIP flood insurance, affix at least 2 building photographs below according to the instructions for Item A6. Identify all photographs with date taken; "Front View" and "Rear View"; and, if required, "Right Side View" and "Left Side View." When applicable, photographs must show the foundation with representative examples of the flood openings or vents, as indicated in Section A8. If submitting more photographs than will fit on this page, use the Continuation Page.




Photo One

Front View Photo One Caption

6-02-2020

Clear Photo One



Photo Two Caption Rear View 6-02-2020

Clear Photo Two

104722 6/4/20 Bu32

ELEVATION CERTIFICATE

BUILDING PHOTOGRAPHS

Continuation Page

OMB No. 1660-0008

Expiration Date: November 30, 2022

IMPORTANT: In these s	FOR INSURANCE COMPANY USE Policy Number:			
Building Street Address 6001 South Kings Highw				
City Myrtle Beach		State South Carolina	ZIP Code 29576	Company NAIC Number

If submitting more photographs than will fit on the preceding page, affix the additional photographs below. Identify all photographs with: date taken; "Front View" and "Rear View"; and, if required, "Right Side View" and "Left Side View." When applicable, photographs must show the foundation with representative examples of the flood openings or vents, as indicated in Section A8.




Photo Three

Photo Three Caption Right Side View

6-02-2020

Clear Photo Three




Photo Four